



TABLE OF CONTENTS

Important Regulation Notices	2
Definitions	2
It is unlawful	4
Special Restriction: Special Request	4
Licence Requirements	4
Licence Fees	5
Open Seasons (General information)	5,6
Bag Limits and Possession Limits	6
Evidence of Species and Sex	6
Compulsory Reporting	6, 7
Possession and Transport	7
Hunting Methods	7
Limited Entry Hunting	8
Highway No Shooting Areas	8
Furbearer open seasons	9
Observe, Record, Report	10
Region 1	11
Region 2	17
Regions 3 and 8	23
Region 4	31
Region 5	38
Region 6	43
Region 7	50
Fish and Wildlife Branch addresses	60

IMPORTANT REGULATION NOTICES 1980/81

This is not a résumé of all changes in the regulations for this year. Major changes from last year's regulations are shown in **coloured type**, in the following pages.

1. For administrative purposes, the Similkameen, Okanagan and Kettle Valley Areas have been consolidated to form the "Okanagan" Region. All enquiries related to M.U.'s 4-10 to 4-13, 3-1 to 3-11 and 3-21 to 3-25 should be directed to the Pentiction office of the Fish and Wildlife Branch. Open seasons for M.U.'s 4-10 to 4-13 are found on Pages 33, 34 and 35.

- 2. Sportsmen should note the "endorsement" requirements (i.e. a stamped species licence) that have been implemented for the hunting of mature bull moose in a portion of Regions 6 and 7, deer in a portion of M.U. 1-5, antierless deer and elk in the Kootenay Region and antierless deer in M.U. 5-3. Applications for Endorsements are available at all Regional Fish and Wildlife Branch offices.
- 3. New special antler length restrictions for deer and moose have been implemented in various areas of the province. Sportsmen should note these restrictions for male Mule deer in a portion of M.U. 1-5, and for bull Moose in M.U. 6-1 and in the Omineca portion of Region 7.
- Open seasons and bag limits for fur-bearers (coyote, raccoon, skunk, fox, lynx, wolverine and bobcat) are given on Page 9.
- Sportsmen are reminded that Evidence of Species and Sex is required on all carcasses. This includes both male and females in all open seasons.

DEFINITIONS

Antlered Animal means a member of the deer family over one year of age bearing visible bony antlers.

Antleriess Animal means a member of the deer family bearing no visible bony antlers. The small skin or hair covered protuberances of fawns and calves do not constitute antlers.

Arrow means a slender shaft, which may be pointed at one end and may be feathered at the opposite end, for shooting from a bow.

Bait means anything, including meat, cereals, cultivated crops, restrained animal or any manufactured product or material, that may attract wildlife and includes plastic or other imitation foods but does not include a decoy as described under these regulations.

B.C. Resident means a person who resides in the Province, and who has been in actual residence therein for the immediately preceding six (6) months prior to any application under the Wildlife Act.

Big Game means any mountain sheep, mountain goat, caribou, elk, moose, deer, grizzly bear, black bear, cougar, wolf or mammal designated by regulation.

Bolt means a shaft or missile designed to be shot from a crossbow or catapult.

Bow means any flexible curved device with a cord connecting two or more ends used to propel arrows, but does not include a cross-bow.

Bucks and Bulls are males of the Deer family who are antiered animals.

Cancelled Species Licence means a species licence from which the portion bearing the month and day of the month have been removed by the hunter to indicate the date of kill. The Species Licence must be cancelled immediately upon killing the animal.

Crossbow means a bow set transversely on a stock which has a trigger device used to hold the bowstring for purposes of firing a bolt or stone or other projectile. (Note: The use of crossbows is permitted during special Bow and Arrow seasons unless excepted under Regional schedules.)

Decoy means any material or manufactured product that simulates the appearance or has the form of wildlife.

Deer Family means moose, caribou, deer and elk.

Endorsed Species Licence means a species licence which has been stamped on the reverse side by an official of the Field and Whitelite Branch to indicate the type of animal which the human is permitted to take and this area in which he must find.

Firearms (Wildlife Act) means any gun using, as a propellant, explosives, compressed air or gas, and in addition, includes air or pellet guns and includes a long bow or crossbow.

Firearms (Firearms Act) includes any gun using, as a propellant, explosives, compressed air or gas. (Note: long bows and cross-bows are not included under the Firearms Act).

Full Curl Ram means any male mountain sheep which has attained the age of eight (8) years as determined by the horn annuli or whose horn tip extends upwards beyond a straight line drawn between the centre of the nostril and the lowest hindmost portion of the base of the horn.

%Curl Ram means any male mountain sheep which has attained the age of six (6) years as determined by the horn annuli or whose horn tip, when viewed from the side extends beyond a straight line drawn through the centre of the eye and at right angles through a line drawn between the centre of the nostril and the lowest hindmost portion of the base of the horn.

Legal rams cannot be identified unless viewed from the side. Horn annuli do not constitute a good field guide for aging sheep. These field definitions adequately conform to legal definitions, copies of which are available at Fish and Wildlife Branch offices.

Fur-bearing animal means any fox, badger, beaver, marten, fisher, Canada lynx, bobcat, mink, muskrat, land otter, raccoon, skunk, red squirrel, sea otter, weasel, wolverine, wolf or coyote.

Game Bird means any grouse, partridge, quail, pheasant, ptarmigan, migratory game bird, or bird designated by regulation,

Game includes all big game, game birds and fur-bearing animals.

Hunt and Hunting includes any searching for, chasing, pursuing, worrying, following after or on the trail of, stalking, or lying in wait for any wildlife;

(a) while in possession of a raptor, firearm or other weapon; or

(b) with intention to capture any wildlife and any shooting at any wildlife, whether or not in any such case the wildlife is then or subsequently wounded, killed, or captured

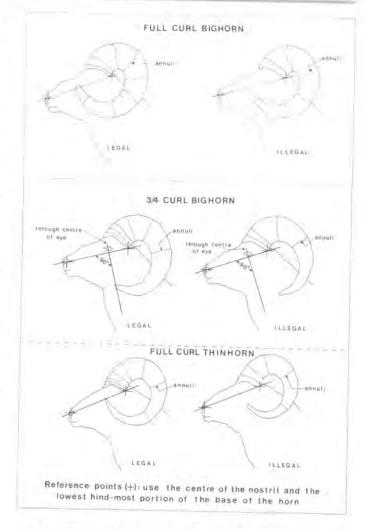
Licence Year means the period from April 1 to March 31 of the following year.

Loaded Firearm means any firearm containing live ammunition in either the breech or the magazine. A clip containing live ammunition, when attached to the firearm in an operating position, is considered as the magazine.

Migratory Game Birds for which there is an open season in B.C. and for which a Canadian Migratory Bird hunting permit is required are waterfowl (ducks and geese, including brant), coot, common snipe, band-tailed pigeon and mourning dove.

No Hunting Area means a designated area in which hunting (see definition) is prohibited.

No Shooting Area means a designated area in which the discharge of firearms is prohibited under the Firearms Act. NOTE: No Shoot-



ing Areas as prescribed under the Firearms Act are open to the use of Bows and arrows and Crossbows unless specifically restricted under hunting regulations.

Power Boat means any boat, canoe or yacht powered by electric, gasoline, oil, steam or other mechanical means, but not a boat powered by oars or by an outboard motor which has been detached or removed from its operating position.

Small Game includes fur-bearing animals and game birds.

Wildlife means game and other species of vertebrates designated by regulation.

Region 1 — VANCOUVER ISLAND, being comprised of Management Units No.'s 1-1 to 1-15.

Region 2 — LOWER MAINLAND, being comprised of Management Units No.'s 2-1 to 2-15.

Region 3 — THOMPSON-MICOLA, being comprised of Management Units No.'s 3-13 to 3-26 and 3-26 to 3-46.

Region 4 — KOOTENAY, being comprised of Management Units No.'s 4-1 to 4-9 and 4-14 to 4-40.

Region 5 — CARIBOO, being comprised of Management Units No.'s 5-1 to 5-16.

Region 6 — SKEENA, being comprised of Management Units No.'s 6-1 to 6-29.

Region 7 — OMINECA-PEACE, being comprised of Management Units No.'s 7-1 to 7-56.

Region 6 — OKANAGAN, being comprised of Maccomment Units : \$4 to 3-11, 3-21 to 3-25 and 4-10 to 111.

IT IS UNLAWFUL . . .

- to make a false statement to a Conservation Officer or Constable.
- to hunt Game animals at any time throughout the year except during the open season, or by authority of a permit issued under the Wildlife Act.
- to use any other person's licence or permit, or to loan or transfer any licence or permit under any circumstances.
- to be in possession of a big game animal without a properly cancelled species licence.
- for a hunter to continue to hunt game species on any day in which he has taken his daily or seasonal bag limit of that species of game.
- to hunt moose, elk, mountain sheep, mountain goat, caribou or grizzly bear with a shotgun. (Shotguns may be used only for the hunting of deer, black bear, cougar, coyote, wolf, game birds and small game). NOTE: a person using a shotgun for hunting deer, black bear, cougar and wolf must: (a) use a bore size of 20 gauge or larger; and (b) use shells of shot size SG, or larger.
- . to hunt game birds with a rifle, except grouse and ptarmigan.
- to hunt Migratory Game Birds using: a rifle, or shotgun loaded with a single bullet; or any weapon other than a bow and arrow or a shotgun not larger than number 10 gauge.
- to use, while hunting Migratory Game Birds, more than one shotgun, unless each shotgun in excess of one, is disassembled or unloaded and encased.
- to use or possess any swivel, set gun, machine gun, or any gun larger than a 10 gauge, or possess a pump, repeating or autoloading shotgun without a plugged magazine incapable of holding more than two shells.
- to use full metal jacketed, non-expanding, tracers, incendiary or explosive bullets for hunting game.
- to use rimfire cartridges for hunting big game.
- to carry loaded firearms in or on or discharge same from an automobile, snowmobile or other vehicle either on or off a highway, or from an aircraft.
- . to hunt or transport hunters or wildlife by helicopters.
- to shoot from any sailboat, power boat, aircraft or motorized vehicle, or any vehicle to which a draught animal is attached while hunting wildlife.
- to use a sailboat, power boat, aircraft, motorized vehicle or any vehicle to which a draught animal is attached to disturb game for the purpose of driving them towards another hunter.
- to hunt wildlife, while in possession of a firearm, by the use of a light from one hour after sunset to one hour before sunrise.
- to have in possession, place or set poison for the taking or killing of any wildlife.
- . to possess or keep in captivity any wildlife without a permit.
- to possess or wantonly take, injure or destroy a bird or the nest of a bird except the nest and eggs of crows, English sparrows,

magpies, Rock doves or European starlings as designated by regulation.

- . to buy or sell migratory birds or their eggs or nests.
- for any person to buy, sell, trade, or barter any fur-bearer pelt unless.
- (a) he is the holder of a valid trapping licence or permit or
- (b) he is the holder of a valid fur-traders licence or
- (c) he has taken a fur-bearer under a valid hunting licence, in a prescribed open season.

(NOTE: See Royalty Fees Section on Page 5)

- to buy, sell or barter or offer to buy, sell or barter any wildlife meat except as authorized by permit.
- for a hunter to waste or wantonly dispose of a migratory bird killed or retrieved by him or in his possession.
- to place bait for the purpose of attracting a migratory game bird, except under permit.
- to use live birds as decoys, or recorded bird calls to hunt game birds.
- to discharge, dump, discard or dispose of litter on any land or fresh water.
- to hunt on private property without permission.
- to shoot or capture any hawk, owl or eagle.
- . to deface any notice posted under authority of the Wildlife Act.

PENALTIES

- (1) There is an automatic cancellation of a Migratory game bird hunting permit upon conviction of an offence under the Migratory Bird Convention Act.
- (2) There may be a suspension or cancellation of licence upon conviction of an offence under the Wildlife Act or Firearms Act.

SPECIAL RESTRICTION

In Regions 1, 3 and 4 there are no open seasons on female or other Grizzly Bear in the company of two year old or younger Grizzly Bear or on two year old or younger Grizzly Bear.

In Regions 5, 6 and 7 there are no open seasons on female or other Grizzly Bear in the company of one year old or younger Grizzly Bear or on one year old or younger Grizzly Bear.

Do not shoot any member of a Grizzly Bear family unit.

SPECIAL REGILEST

Finalitys are consuminged to select male mountain good when familian. Males, limit to be larger than templar and males mainly do not exhibit a noticeable curvature at the lip at the norm. In addition makes tend not to be found in narmy/Kid women.

LICENCE REQUIREMENTS

All persons of any age must obtain a hunting licence if he hunts wildlife in British Columbia. There is no reduced fee for young people. All persons 14 years of age or over, whose place of residence is within the Province of British Columbia shall be issued a hunting licence provided:

(a) he possesses a certificate signifying that he has successfully

completed a Conservation and Outdoor Recreation Education Examination, or

(b) he has been issued a previous hunting licence after his 14th birthday.

A person under 18 years of age must submit an official "acknowledgement of responsibility" form signed by his parent or guardian before obtaining a hunting licence. In addition, a person under 18, when carrying a firearm, must be accompanied and closely supervised by a person 20 years of age or older.

NOTE: Persons under 14 years of age may obtain a hunting licence, without taking a complusory examination, provided they comply with restrictions contained in the Criminal Code and other Provincial Regulations.

NOTICE TO NON-RESIDENT HUNTERS

Non-residents of British Columbia hunting Big Game must be accompanied by a licenced B.C. guide. On the completion of the hunt non-residents must obtain a completed form of declaration from their guide. Failure to do so constitutes an offense on the part of the hunter and the guide. A Non-resident of B.C. who is a resident of Canada may be accompanied by a Canadian resident of B.C. instead of a licenced B.C. guide, if he has first obtained a permit from the Fish and Wildlife Branch, Victoria. Official application forms for such permits are available from all Fish and Wildlife Branch offices. Please allow at least 3 weeks for processing and permit Issuance by the Fish and Wildlife Branch in Victoria. Special restrictions on non-resident hunting are indicated under

LICENCE AVAILABILITY

Regional schedules

Resident licences are available at all Government Agents' Offices and some Fish and Wildlife Branch Offices and many sporting goods stores.

Non-resident licences are only available from Regional Fish and Wildlife Branch Offices, Government Agents, the Cache Creek Checking Station, and the Fish and Wildlife Branch, Parliament Buildings, Victoria, V8V 1X4. Non-residents may obtain their licences by mail.

REFUNDS

Licence fees will not be refunded except under exceptional circumstances and with the approval of the Director, Fish and Wildlife Branch. Refund requests will only be considered if submitted within 1 month following the event occasioning the claim.

HUNTING LICENCE FEES

The following fees apply Province-wide. Additional licence requirements are indicated under certain regional schedules.

A person to carry a firearm A resident of British Columbia To hunt all game and carry firearms To a person 65 years of age or over to hunt all game and carry firearms	7.00
To hunt all game and carry firearms To a person 65 years of age or over to hunt all game and	7.00
	1.00
A resident of Canada (not B.C.) To hunt all game and carry firearms To a person 65 years of age or over to hunt all game and carry firearms	7.00

A non-resident

required)

only and carry firearms	25.00
To a person not a resident in Canada to hunt all game and carry firearms	75.00
A person to hunt with bow or crossbow (required in addition to a regular hunting licence)	3.00
Duplicate Hunting Licences To a person who can satisfactorily prove his hunting licence has been lost or destroyed (an affidavit is	

o a person not a resident in Canada to hunt dame hirds

Duplicate Species Licence

To a person who can satisfactorily prove his species licence has been lost or destroyed (an affidavit is required)

Canadian Migratory Game Bird Hunting Permit

When hunting or transporting migratory game birds, you must carry with you a valid Canadian Migratory Bird hunting permit in addition to any required provincial hunting licence. The permit is available at the Post Office for a fee of \$3.50.

SPECIES LICENCE FEES

Species licences are required for the hunting of the following big game animals and are required in addition to the basic licences listed above.

Licences	B.C. Resident	Non-B.C. Resident
Black Bear	4.00	40.00
Caribou	10.00	100.00
Cougar	10.00*	100.00
Deer	4.00	50.00
Elk	10.00	100.00
Grizzly Bear	35.00*	300.00
Moose	10.00	100.00
Mountain Goat	15.00*	100.00
Mountain Sheep	25.00*	250.00
Wolf	77.72	75.00

*Resident licences for these species are not valid until the second day after the date of issue.

Any person who kills any of the above blg game species must immediately cancel the appropriate species licence. All hunting and species licences expire March 31. (Licences issued in March of any year shall expire March 31 of the following year.) Hunters are reminded that they should retain their current basic hunting licence after the expiry date as they are to be produced upon application for licence renewal.

ROYALTY FEES

Every holder of a valid hunting licence who kills a fur-bearing animal is exempt from paying the prescribed royalty unless he offers the pelt for sale. See current Trapping Regulations Synopsis for royalty fees. Payment of a royalty fee is required only upon the initial sale of the pelt.

OPEN SEASONS

For the purpose of defining the open seasons for big game, small game and game birds the Province is divided into Management Units (M.U.'s) being B.C. Reg. 415/75. For the purpose of these hunting regulations, A and B parts of a Management Unit shall be

2.00

considered as separate units. The open seasons for the hunting of each species of game are shown in Regional schedules on the following pages. All dates mentioned therein are inclusive.

Unless seasons are indicated there are no open seasons on any game animal. Where open seasons do not apply to the entire Management Unit reference is given to detailed maps showing the area and describing the pertinent regulations. The open seasons declared by these Regulations shall cease to be in effect in any area covered by a closure order issued by the Forest Service of the Ministry of Forests and shall continue ineffective during the period covered by such forest closure order.

Dates for Hunting Seasons may be changed by order of the Minister only in unusual conditions. Such changes will be given local publicity.

BAG LIMITS AND POSSESSION LIMITS

Season bag limits for big and small game and daily bag limits for game birds for each Management Unit are shown in the Regional schedules on the following pages directly following the date of the open season.

Where special restrictions exist as to species, sex or age, they are shown on detailed maps,

These bag limits are printed in bold type, e.g. 3.

Where no bag limit is in effect, the abbreviation NBL appears.

An entry such as "2(1)" for ungulates in the schedules means the bag limit is two animals of that species in the aggregate, one of which may be antierless.

An entry such as 2 for Big Game (except ungulates) and Small Game in the schedules means the bag limit and possession limit is two animals.

An entry such as 10(20) for Upland Game Birds and Migratory Game Birds in the schedules means the bag limit is 10 while the possession limit is 20.

Subject to exceptions in the Regional schedules or below, the maximum number of each species of small game and big game which a hunter may take in the Province in one licence year (the season bag limit) is one. Provincial Bag Limits may be achieved by hunting in one or more regions provided the Regional Bag Limits are not exceeded.

(1) Deer: the maximum number which a hunter may take in one licence year is two (2).

NOTE: The Provincial dag limit of two for deer may only be exceeded up to the Regional dag limit by hunting an Vurnouver stand in Region 1 on Texasia Island in Region 2 and in M.S. 1-12 and 6-12 in Region 8. The Provincial day limit of two turings on may 40T be exceeded by hunting first on Vancouver Island, on Texasia island on by M.U. 3 6-12 or 5-13 and then hunting in other pressurements he load limit is 2 or force.

(2) Black Bear: The maximum number which a hunter may take in one licence year is two (2).

NOTE: For Black Bear, the Provincial Bag Limit may be exceeded in Regions 3 and 8 (M.U.'s 3-9 to 3-12, 3-16, 3-20 to 3-27, 3-29, 3-30 and 3-33).

(3) Cougar: The maximum number which a hunter may take in one licence year is two (2).

NOTE: For Cougar, the Provincial Bag Limit may be exceeded in Region 3 (M.U.'s 3-38 to 3-41).

(4) Wolf: The maximum number which a hunter may take in one

licence year is three (3).

NOTE: For wolf, the provincial bag limit may be exceeded in Regions 6 and 7.

- (5) Coyote, Raccoon, Skunk and Fox: There is no maximum number which a hunter may take in one licence year. No bag limit. (NBL).
- (6) Wolverine and Lynx: The maximum number which a hunter may take in one licence year is one (1) of each species.
- (7) Bobcat: The maximum number which a hunter may take in one licence year (the season bag limit) is five (5).

No Person while in the field either actually hunting or returning from hunting shall have in his possession game birds in excess of three times the daily limit. For possession limits on migratory game birds see Regional schedules.

The daily bag limit for all Geese in aggregate is 5 possession (10).

PROTECTED MAMMALS

Sportsmen are reminded that the following mammals are protected under authority of the Wildlife Act.

- (1) Yellow Badger
- (2) Mountain Cottontail
- (3) White-tailed Jackrabbit

RARE AND ENDANGERED SPECIES

The following species are designated a run and recongues in E.C. and may not be killed for any a spon

- (1) Vancouver Island Marmon
- (2) Sea Ofter
- (3) White Pelinan
- (4) Eurrawing Over

EVIDENCE OF SPECIES AND SEX

Detailed information is available at Fish and Wildlife offices.

Big Game and Small Game

Evidence of Species shall be provided by leaving a readily identifiable part of the hide to a portion of the carcass.

Evidence of sex shall be provided as per 1 or 2 below:

- (1) leaving attached to a portion of the carcass:
 - a) in males; a testicle or portion of the penis
 - b) in females; a portion of the udder or teats
- (2) for antiered animals (except Caribou), sheep or goats the horns or antiers attached to a portion of the carcass shall provide evidence of sex as an alternative to 1(a) and (b) above.

Adequate evidence of species and sex must be provided in addition to parts required for compulsory inspection (page 7).

NOTE: leaving adequate evidence of species and sex as in (a) and (b) above will NOT contaminate the meat.

Game Birds

Evidence of species and sex shall be provided by leaving one wing and the plumage thereof attached to the carcass.

Export Permits

All hunters (Resident and Non-resident), in order to export game from the Province, must obtain a permit for this purpose from any Conservation Officer. Also see Notice to Non-Resident Hunters on page 5.

COMPULSORY REPORTING

The Fish and Wildlife Branch will be operating numerous Checking Stations throughout the Province. It is mandatory for all hunters to

stop at all checking stations and report. Hunters are reminded that certain species of game must be reported at designated compulsory check centres to an officer of the Fish and Wildlife Branch for purposes of taking measurements or parts of the animals required for management. Sportsmen must also leave evidence of species and sex attached to the carcass, consistent with the section as outlined above.

Each Region of the Fish and Wildlife Branch has established designated centres where Compulsory Reporting of Caribou, Grizzly Bear, Cougar, Mountain Sheep and Mountain Goat must take place. All such Compulsory check centres are open during working hours (8:30 a.m. to 4:30 p.m.), Monday to Friday. If two or more animals are to be checked, 24 hours notice (by phone) must be given to staff of designated centres. In addition the Provincial Cache Creek Checking Station will serve as a compulsory reporting centre during normal operating hours from September through November.

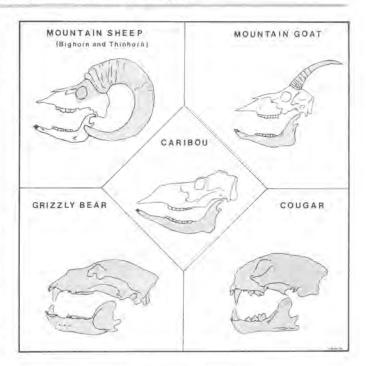
All Caribou, Mountain Sheep, Mountain Goat, Grizzly Bear and Cougar taken in the Province by hunting must be inspected at a designated centre by a Conservation Officer, Wildlife Biologist, Wildlife Technician or Official at a designated Game Check Station of the Fish and Wildlife Branch for purposes of taking measurement or parts of the animal required for management (i.e. tooth) within ten (10) days of the kill except:

- (1) Persons who gain written approval from a Conservation Officer, Wildlife Biologist, Wildlife Technician or Official at a Game Check Station of the Fish and Wildlife Branch prior to hunting can submit such animals for inspection within ten (10) after the last day of the hunt: or
- (2) Persons who use the services of a licenced guide for the purpose of killing a Caribou, Grizzly Bear, Mountain Goat or Mountain Sheep can submit such animals for inspection within ten (10) days after the last day of the continuous season in which the animal was taken (i.e. fall killed Grizzly Bear must be submitted after the end of the fall season), or
- (3) Persons who kill a Grizzly Bear in Region 4 must submit such animals for inspection within four (4) days of the date of kill. Parts required for compulsory inspection include:
 - a) the skull with lower jaw (both skinned out) and the hide, or part of it, for all Grizzly Bear and Cougar.
 - b) the horns and lower jaw for all Mountain Goat,
 - c) the lower jaw for all Caribou and the lower jaw and antiers for all Caribou taken in Region 5. See also page 39.
 - d) that portion of the skull including the eyesocket and horns for all Mountain Sheep (i.e. Dall, Stone, California and Rocky Mto.)
- e) the skull with lower jaw for all wolf taken in Region 1. Information required for compulsory inspection includes:
 - a) the location where the animal was killed,
 - b) the date the animal was killed and
 - c) the number of days the licencee hunted before killing the animal.

Those portions required to be submitted for inspection are shaded gray in the diagram on this page.

POSSESSION AND TRANSPORT

No person shall possess or transport game unless adequate evidence of species and sex remains attached to the animal carcass. Such evidence may be removed:



(a) when the carcass is prepared for immediate cooking or

(b) after the carcass is taken to the residence of the owner for preservation or consumption.

Any person wishing to transport a portion of a carcass as a gift should obtain a Sundry Permit from the Fish and Wildlife Branch or possess the species licence under which the animal was taken and have a record of the successful hunter's hunting licence number, his name and address. Any person having had a carcass butchered and packaged should obtain from the butcher a receipt which indicates the hunter's licence number, species tag number, and the species and sex of the animal taken.

CONVENTION ON INTERNATIONAL TRADE

The "Convention on International Trade of Endangered Flora and Fauna" requires that a special Convention export permit be obtained for the export from Canada of all Rocky Mountain and California Bighorn Mountain Sheep, Grizzly Bear, Cougar, Lynx, Bobcat and Wolf or parts of these animals. Such permits for animals or parts thereof, leaving Canada direct from British Columbia may be obtained only at certain offices during normal working hours. Check the Regional schedules for the location of these centres. The Cache Creek Check Station will issue Convention permits.

HUNTING METHODS

Specific restrictions on the use of firearms for a given Management Unit are outlined under the detailed maps on the following pages.

Archery Hunting

Bows and arrow and crossbows and bolts (quarrel) may be used for hunting all big game, small game and game birds except a

crossbow is prohibited to hunt Migratory Game Birds. The following restrictions apply to the use of Bows and Crossbows Provincewide. Check Regional Schedules for open seasons and additional restrictions.

Crossbows

(1) No person shall hunt Big Game, other than deer, with a crossbow having a pull of less than 68 kg (150 lbs.) and a bolt (quarrel) weighing not less than 16.2 grams (250 grains).

(2) No person shall hunt deer, Small Game, or Game Birds with a crossbow having a pull less than 55 kg (120 lbs.) and a bolt (quarrel) weighing not less than 16.2 grams (250 grains).

(3) No person shall hunt Big Game with a Crossbow having a bolt (quarrel) other than one having a broadhead at least 2.22 centimeters (% of an inch) at the widest point.

Bows and Arrow

No person shall hunt Big Game with a Bow having a pull of less than 18 kg (40 lbs.) within the archer's draw length and an arrow other than one having a broadhead at least 2.22 centimeters (% of an inch) at the widest point.

No person shall hunt Small Game with a bow having a pull of less than 18 kg (40 lbs.) within the archer's draw length.

Muzzle Loaders

A muzzle loader containing powder and shot in the barrel but UNPRIMED (i.e. no powder in the pan of a flint lock or no cap on the nipple of a percussion lock) does not consitute a loaded firearm.

Dogs

The use of dogs is permitted in the hunting of all game except Mountain Sheep, Mountain Goat, Elk, Caribou and Moose.

Dogs must be on leash when used to hunt Mule Deer, Black-tailed Deer, White-tailed Deer and Fallow Deer.

Any person may train dogs by allowing them to pursue game birds under supervision from Aug. 1 to April 30.

Fulcioney

Element Falconova may have game birds (interntory and options) by the base or with the sid of reptors throughout the freelines during the regular again area one as indicated in the regional screening does

Baiting

Throughout the province the hunting of Black Bear and Grizzly Bear by the placing of bait is prohibited.

No person shall hunt Migratory Game Birds within one quarter mile of any baited area where bait has been deposited solely to attract Migratory Game Birds (See It is unlawful ... Page 4.)

Shooting Hours

Shooting hours during which the hunting of game is permitted, except for Migratory Game Birds, are from one hour before sunrise, to one hour after sunset. Exceptions are noted under the open season maps on the following pages.

No person shall hunt Migratory Game Birds earlier than one-half hour before sunrise of later than one-half hour after sunset.

Retrieva

It is lawful for a person to retrieve a dead or injured game animal with the assistance of a power boat provided no person in the power boat is in possession of a loaded firearm. No person shall kill, cripple or wound game without making all reasonable effort to retrieve and include it in his bag limit. The retrieved game shall be killed immediately and included in the hunter's bag limit.

Recreational Atlas

The Ministry of Environment has produced a Provincial Recreational Atlas which depicts the Administrative and Management Unit boundaries.

Special Note: Hunters should note that the "M.U. 4-21" designation on Page 23 of the B.C. Recreational Atlas (1st edition) is in error and should be "M.U. 4-27".

Detailed maps of various parts of the Province may be obtained from a Government Agent or the Director, Surveys and Mapping Branch, Ministry of Environment, Victoria, B.C.

Bear Meat

To prevent possible infection by Trichinosis, bear meat should not be consumed unless it is thoroughly cooked or adequately frozen for a period of time.

Park Restrictions

National Parks

Hunting and the transportation of an "unsealed" firearm is prohibited in all National Parks.

Provincial Parks and Recreational Areas

Hunting and/or the discharge of firearms is not permitted in any Class C Park, Nature Conservancy Areas, nor in the majority of Class A or B Parks and Recreation Areas.

Only those Parks and Recreation Areas listed in the following regional summaries are open to hunting and/or the discharge of firearms. These Parks and Recreation Areas are only open during the legal hunting season as described in the regional summaries.

Ecological Reserves

Hunting, trapping or fishing is not permitted in any Ecological Reserve in B.C. A complete list of Reserves is available from: Ecological Reserves Division, Ministry of Lands, Parks and Housing, Parliament Buildings, Victoria, V8V 1X4.

Municipalities and Regional Districts

Most municipalities have local by-laws restricting and controlling the use of firearms within their boundaries. Consult Municipal Clerks and Regional Districts for details of closures. The Fish and Wildlife Branch publishes the Fraser Valley Special Area brochure which depicts Provincial and Municipal firearm regulations in the Fraser Valley.

LIMITED ENTRY HUNTING

Announcements on Limited Entry Hunting Seasons have been made through the news media. Hunters are reminded that announcements are generally given in May of each year. Further information is available at all Fish and Wildlife Branch Offices. Hunters should note that special licence restrictions apply within those areas designated as Limited Entry Hunting Areas. Please check regional schedules in the following pages.

HIGHWAY NO SHOOTING AREAS

The discharge of firearms is prohibited within .4km (¼ mile) of either side of the centreline of the following highways.

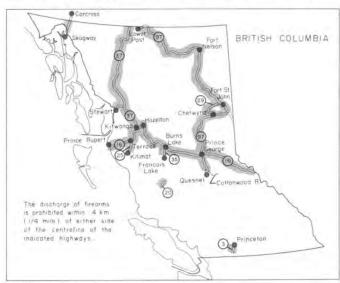
HIGHWAY 3: between Manning Park and Princeton

HIGHWAY 16: between Prince Rupert and B.C./ Alberta border. HIGHWAY 20: between Young Creek campsite and Lot 1360

HIGHWAY 25: between Kitimat and Terrace

HIGHWAY 29: between Chetwynd and Highway 97 (northeast of Fort St John)

HISHWAY 35:	briween François Lake and Burns Lake
HIGHWAY 37:	between Kitwanga and B.C./Yukon border
HIGHWAY 97:	between the Cottonwood River and Lower Post



Hunters should also note that the discharge of firearms is prohibited 1 km from either side of the centreline of the Skagway-Carcross Road between Log Cabin and the B.C./Yukon border.

OPEN SEASONS - FUR-BEARERS

(Coyote, Raccoon, Skunk, Fox, Bobcat, Lynx and Wolverine).

Species	Open Seasons	Bag Limit	Management Units	
Coyote	April 1—March 31	NBL	1-14, 1-15 2-2 to 2-15 3-1 to 3-41 4-10 to 4-13 5-1 to 5-9, 5-12 to 5-15	
	Nov. 1-Feb. 28 Sept. 10-March 31	NBL 10	3-42 to 3-44 4-1 to 4-9, 4-14 to 4-40	
	Sept. 1-March 31 Sept. 1-March 31	NBL 10	5-10, 5-11 6-1, 6-2, 6-4 to 6-6, 6-8, 6-9	
	Sept. 15-March 31 Sept. 1-March 31	10 NBL	6-3, 6-7, 6-10, 6-11, 6-14 to 6-29 7-2 to 7-56	
Skunk	April 1-March 31	NBL	1-14, 1-15 2-2 to 2-15 3-1 to 3-44 4-1 to 4-40	
Raccoon	April 1-March 31	NBL	1-1 to 1-13 2-2 to 2-15 3-1 to 3-11, 3-14 to 3-17 3-21 to 3-25,	

	April 1-March 31	20	3-32, 3-33 4-1 to 4-40 6-12, 6-13
Fox	April 1-March 31 Nov. 1 to Feb. 28	NBL 1	1-1 to 1-13 3-12 to 3-18, 3-21 to 3-28 3-30 to 3-41
	Oct. 25-Nov. 20	NBL	5-8
Bobcat	Oct. 25-Nov. 16 Nov. 1-March 31	5 5	1-14, 1-15 2-2 to 2-15 3-15 to 3-17, 3-30 to 3-33
	Dec. 1-Feb. 28	1	3-1 to 3-3, 3-8 to 3-11
	Nov. 1-Feb. 28	3	3-4 to 3-7, 3-21 to 3-25
	Nov. 1-Feb. 28	5	3-12 to 3-14, 3-18 to 3-20 3-26 to 3-29, 3-34 to 3-44 4-1 to 4-40
	Dec. 1-Feb. 28	5	5-1 to 5-15
Lynx	Oct. 25-Nov. 16 Nov. 1-Feb. 28	1	1-14, 1-15 3-21 to 3-25, 4-1 to 4-40
	April 1-March 31	1	3-12 to 3-20, 3-26 to 3-44
	Dec. 1-Feb. 28 Oct. 15-Jan. 15	1	5-1 to 5-15 7-2 to 7-56
Wolverine	Oct.25-Nov. 16 Nov. 1-Feb.28	1	1-14, 1-15 3-12 to 3-20, 3-26 to 3-44, 4-1 to 4-9, 4-14 to 4-40
	Sept. 15-Nov. 15	1	6-1 to 6-11 6-14 to 6-29
	Sept. 15-Jan. 15	1	7-3, 7-17, 7-18, 7-23
	Oct. 15-Jan. 15	1	7-31 to 7-36 7-42 to 7-56
	Sept. 1-Jan. 15	1	7-37 to 7-41



Help Maintain Our Wildlife Resources

OBSERVE RECORD REPORT

Fish & Wildlife violations

The unethical hunter is a threat to both wildlife and the hunting recreation. Regulations are set for the protection of wildlife populations, and those who violate these regulations damage the wildlife resources of our province. The first result is a loss of game to the legitimate hunter. But other wildlife users suffer as well, and often tend to blame all hunters for the actions of a few. In this way, the unethical hunter can damage the public image of hunting, resulting in a loss as well of hunting opportunities.

The Conservation Officer is responsible for the enforcement of Wildlife Regulations, but the job is an enormous one. British Columbia is a large and rugged province, and many hunting activities take place in remote areas. This means that offences may be committed, and damage done, without the offenders always being apprehended. When this happens, both wildlife and the sport of hunting suffer the consequences.

An important goal of enforcement is the prevention of violations before the damage is done. This is where you can help. The watchful eyes of sportsmen throughout the province can provide a strong deterrent to potential violators and stop wildlife offences before they happen.

What can you do?

Observe, Record, Report

Remember: Do NOT confront a suspected violator. You cannot make a "citizen's arrest" or seize private property as evidence. Only a Conservation Officer or a constable is legally authorized to do this. Instead:

Observe:

To be aware of an offence taking place, you must familiarize yourself with current regulations. Some common violations are:

- (1) Killing game during a closed season.
- (2) Killing female or young animals during a male only season.
- (3) Exceeding the daily bag limit of game, game birds or game fish.
- (4) Angling in closed areas.
- (5) Property damage (shooting powerline insulators, roadsigns, industrial equipment).
- (6) Night hunting or pitlamping.

Record:

Carry a pencil and record your observations in note form as soon as you can. Photographs provide an extremely useful addition to these observations if they can be taken without alarming the violator. Take note of any features that will be of use to the enforcement officer in his investigation. These include:

- (1) Time, date, location and weather conditions.
- (2) Identity of violator or accurate description (size, clothing, hair colour, etc.)
- (3) Identity or description of companions.

- (4) Vehicle licence and description.
- (5) Evidence at the scene (head or viscera of animal, empty cartridges, etc.)
- (6) Action of the violator(s) (number of shots, etc.)

Report:

Your observations as soon as possible to the nearest Conservation Officer or to police. Telephone the toll-free number Zenith 2235 where your complaint will be registered. The longer you wait, the more difficult it will be to investigate the violation.

Always give your name, address and phone number to verify that your intentions are serious.

OBSERVE, RECORD AND REPORT is being developed in co-operation with the B.C. WILDLIFE FEDERATION

Hunters are reminded that the onus is on them to clearly identify the species and sex of their target before shooting.

Every person who has a firearm in his possession or under his control shall exercise due care for the safety of other persons and property.

Point firearms at game only and never use a scope sighted rifle to observe another human being.

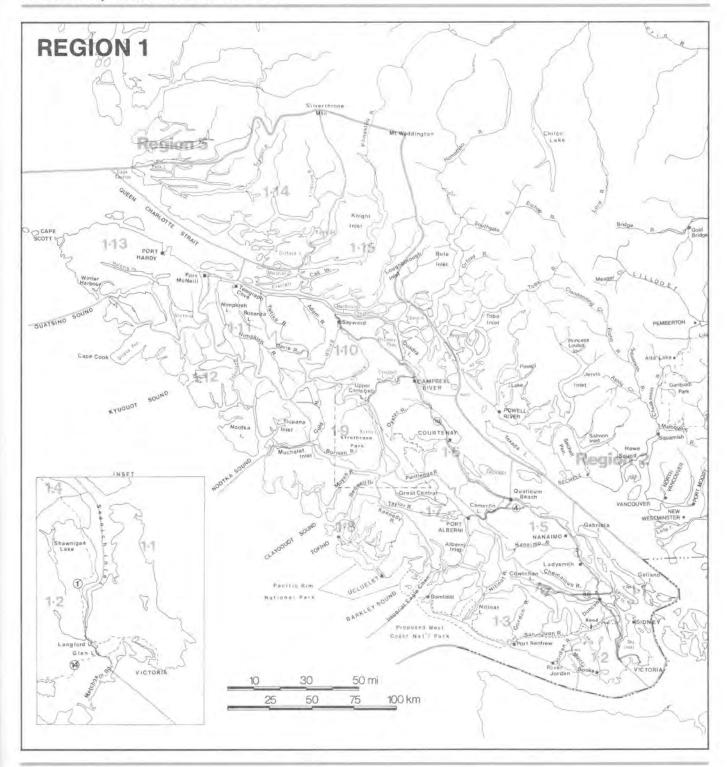
The Fish and Wildlife Branch would appreciate the reporting of any tagged bird or mammal to the Fish and Wildlife Branch, Parliament Buildings, Victoria, B.C.

GAME CHECK STATIONS

Each year the Fish and Wildlife Branch operates Game. Check stations on well travelled roads in order to contact a large number of sportsmen returning from hunting. All hunters, with or without game, are required by law to stop and report at any Game Check. Sportsmen will be asked to provide information about their hunting activity, including the location and species hunted, time spent hunting and success. Animals taken by hunters will be checked to determine sex, age and condition. Biological samples may be taken, i.e., a lower front tooth. The collected data is used to set hunting seasons and to effect good land management in cooperation with other private and government agencies. These efforts assure the maintenance of your resource and your recreation.

Game Checks provide an opportunity for direct contact between the sportsman and the Fish and Wildlife Branch. Sportsmen are encouraged to ask questions about, or comment on, hunting regulations and wildlife management. We need to know your requirements. At certain locations, sportsmen are checked to determine their compliance with wildlife and firearms laws.

The Game Check procedure usually only takes a few minutes, but provides valuable information that will be used for many years in developing better wildlife management strategies. Please take the opportunity to assist us in protecting your wildlife and your recreational opportunities.



REGION 1, VANCOUVER ISLAND — OPEN SEASONS

REGION 1 - VANCOUVER ISLAND

Regional Headquarters — Nanaimo District Offices — Campbell River, Courtenay, Duncan, Gold River, Port Alberni, Port Hardy, Victoria

MAJOR REGULATION CHANGES

- (1) a) Mills (Black-Islied) Dear Huntern Wilning In Himfliding In that portion of M LL 1-5 as shown in Map A5, (Nanajino Biver witershed), should note the special endorsement and antier restrictions. See Notics to Hunters below.
 - b) Astronams Mole (Black-falled) Over: Hunters should note Map A1, which dedicts an area that has been opened to the hunting of Anteriess deer
- (2) Ell hunting in Region 1 is by Limited Entry Hunting Licence
- (3) Cougar. The open season in M.U.'s 1-4 and 1-5 has been reduced in resources to heavy harvests in some watersheds.
- (4) Wolf. The bag limit has been liberalized in M U 's 1-9; 1-11, 1-12 and 1-13 to reflect the Increased population levels:
- (5) Parks: Hunters should note that D'Arcy Island Park, Discovery Island Marine Park, Pirates Cove Marine Park, Rebecca Spit Marine Park and Sidney Spit Marine Park are closed to nuntrig and the discharge of firmation.

BAG LIMITS

Deer: Unless otherwise indicated the bag limit for Mule (Blacktailed) Deer shall be three (3) of which one (1) may be antierless.

Grouse: The daily aggregate bag limit for Blue, Spruce (Franklin) and Ruffed Grouse shall be ten (10).

COMPULSORY REPORTING

It is mandatory for all Mountain Sheep, Mountain Goat, Grizzly Bear, Cougar and Caribou to be inspected. Designated compulsory check centre is Nanaimo. Animals may be checked at any District Fish and Wildlife Branch office by appointment only. See Page 7 for those portions of an animal which are required.

NOTICE TO HUNTERS

(1) Mule (Black-tailed) Deer: Nanaimo River watershed. See Map A3.

a) Antierless Deer:

All sportsmen wishing to hunt antierless deer in the two areas (Sub-units 3 and 4) as outlined in Map A3, must mail in a valid dear species licence, for endorsement, to an official of the Fish and Wildlife Branch Office in Nanalmo, 324 Terminal Avenue (Ph. 754-1371). Applications for endorsements are available at the Regional and District Fish and Wildlife Branch offices, upon request commencing August 1, 1980 and must be received prior to September 15, 1980. The season for antierless endorsement holders in from Nov. 22 to Dec. 14. A limited number of endorsements will be issued on a Trist come. first served" basis and no fee will be required.

b) Bucks:

All sportsmer weeking to hunt spike bucks in Sub-unit 3 (see Map A3) must mail in a valid deer species ficence for endorsement, to an official of the Fish and Wildlife Branch office in Nanaimo, 324 Terminal Avenue (Ph. 754-1371) Applications for endorsements are available at the Regional and District Fish and Wildlife Branch offices, upon request commencing August 1, 1980 and must be received prior to

September 15, 1980. The season for endorsement holders is from Sept. 27 - Nov. 30. A limited number of endorsements will be issued on a "first come, first served" basis and no fee will be required.

(2) CONVENTION ON INTERNATIONAL TRADE — Export permits will be issued for Bighorn Sheep, Grizzly Bear, Cougar, Lynx, Bobcat and Wolf from the Nanaimo Fish and Wildlife Branch office, and an appointment is necessary at the Campbell River District office. See Convention on International Trade section on Page 7.

(3) Sooke No Hunting and No Shooting Area: Hunters should take note that hunting or the discharge of firearms is prohibited in those areas as outlined on Map A5, Page 15.

(4) The use of rifles for hunting is prohibited in M.U. 1-1 except on Valdes Island, and except by permit elsewhere.

(5) Saanich Peninsula Special Deer Hunting Area — Hunters should take note of the Special Licence area in the Saanich Peninsula. Information is provided on detailed Map A6.

(6) Qualicum National Wildlife Area — Hunting, trapping, fishing and the possession of any firearm (Canada Wildlife Act) is prohibited in this area. For further details contact the Fish and Wildlife Branch in Nanaimo or the Canada Wildlife Service office in Delta (Ph: 946-8546).

(7) The Vancouver Island Marmot is protected and should not be disturbed in its natural habitat.

(8) Nanaimo/Qualicum Bays — Waterfowl hunters will be required to obey special access restrictions while hunting in these areas. Additional enforcement will be carried out by the Fish and Wildlife Branch staff during the open season.

(9) Big Game — All hunters are requested to note and report any abnormalities that may appear near the lips and mouth of any animal taken in Region 1. If the abnormalities are noted on legally killed animals, hunters are asked to collect these abnormalities (freeze if possible) and deliver them to the nearest District Conservation Officer of the Fish and Wildlife Branch.

(10) No Shooting Areas: Hunters should note the Highway No Shooting Areas as outlined on Page 8.

PARKS AND RECREATION AREAS

The following Parks and Recreation Areas are only open to the discharge of firearms from Sept. 6 to June 14 during a lawful game hunting season. Parks and recreation areas not listed are closed to hunting and closed to the discharge of firearms.

Beaumont Marine Park (shotguns only) (M.U. 1-1)

Cape Scott Park (M.U. 1-13)

Chemainus River Park (M.U. 1-5)

China Beach Park (shotguns with shot only) (M.U. 1-3)

Fosselli Park (M.U. 1-7)

Gibson Marine Park (shotguns only) (M.U. 1-8)

Gold River Park (M.U. 1-9)

Koksilah River Park (M.U. 1-4)

Morton Lake Park (M.U. 1-10)

Mount Maxwell Park (shotguns with shot only) (M.U. 1-1)

Octopus Islands Marine Park (shotguns only) (M.U. 1-15)

Octopus Islands Recreation Area (shotguns only) (M.U. 1-15)

Princess Margaret Marine Park (shotguns only) (M.U. 1-1)

Sandy Island Park (shotguns only) (M.U. 1-6)

Schoen Lake Park (M.U. 1-10, 1-11)

Sooke Mountain Park (M.U. 1-2)

Spectacle Lake Park (shotguns with shot only) (M.U. 1-2)

Thurston Bay Marine Park (shotguns only) (M.U. 1-15)

REGION 1, VANCOUVER ISLAND - OPEN SEASONS

OPEN SEASONS

MULE (Black-tailed) DEER

Bucks: Sept. 6 - Nov. 30 Antlerless: Nov. 8 - Nov. 16

Bucks: Sept. 6 - Nov. 30 Antlerless: Nov. 8 - Nov. 16

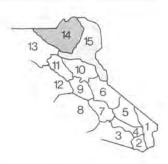
Bucks: Sept. 6 - Nov. 30 3

See Maps A1, A2, A3, A6.

GRIZZLY BEAR

April 1 - May 31 1

April 1 - May 1 1



MULE (Black-tailed) DEER

SPECIAL BOW AND ARROW SEASON

Bucks: Aug. 23 - Sept. 5

Bucks: Aug. 23 - Sept. 5 2

*There is NO Special Bow and Arrow Season on the Gulf Islands in M.U. 1-1. See Maps A1, A2, A3, A6.



BLACK BEAR

Sept. 6 - Dec. 31: 1980 April 1 - June 15: 1981

Sept. 6 - June 15 2

Bow and Arrow Season *All Management Units Aug. 23 - Sept. 5 2

*There is NO Bow and Arrow Season on the Gulf Islands in M.U. 1-1.




* Bucks: Dec. 1 - Dec. 14 3

* Bucks: Dec. 1 - Dec. 14 2

*Open only for deer having two or more prongs on at least one antler. The Head must remain attached to the carcass.

See Map A3.



COUGAR

Nov. 1 - June 30 2

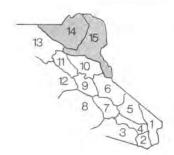
Dec. 15 - Jan. 14 1

Hunters are requested and tristian) femilia cougas in the company of killens in M U u I -I and I-J



MOUNTAIN GOAT

Sept. 6 - Nov. 30 1 See Map A4.

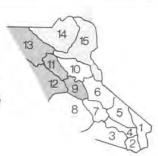


WOLF

Sept. 27 - March 31 3

April 1 - March 31 3

Hunters must submit the skull (including the lower jaw) of all wolf taken on Vancouver Island to an office of the Fish and Wildlife Branch in Region 1.



REGION 1, SPECIAL AREAS, CLOSED AREAS, NO SHOOTING AREAS

GROUSE

(Blue, Spruce (Franklin) and Ruffed)

Aug. 30 - Dec. 31 10 (30)
BOW AND ARROW SEASON

* Aug. 23 - Aug. 29 10 (30)

*There is NO Bow and Arrow season on the Gulf Islands in M.U. 1-1.



DUCKS, COOTS, COMMON SNIPE, SNOW GEESE, ROSS' GEESE

Oct. 11 - Jan. 25

Sept. 15 - Dec. 15

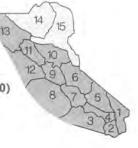
Bag Limits: Ducks: 8 (16)

Coots: 10 (20)

Common Snipe: 10 (20) Snow Geese: 5 (10)

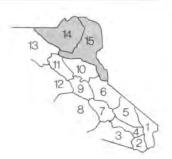
Ross' Geese: 5 (10)
See Provincial Daily Bag Limit

for Geese, Page 6.



PTARMIGAN

Aug. 30 - Oct. 31 5 (15)



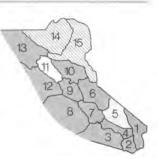
CANADA GEESE, WHITE-FRONTED GEESE

Oct. 11 - Jan. 25 5 (10)

Oct. 11 - Nov. 2 2 (4)

Sept. 15 - Dec. 15 5 (10)

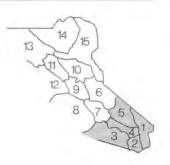
See Provincial Daily Bag Limit for Geese, Page 6.



CALIFORNIA QUAIL

No open season on Mountain Quail

Oct. 11 - Nov. 16 5 (15)



BAND-TAILED PIGEONS

Sept. 1 - Oct. 26 10 (20)

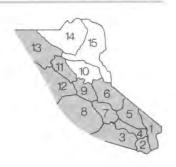
HUNTERS SHOULD NOTE: THERE IS NO BLACK BRANT OPEN SEASON IN 1981.

OPEN SEASONS FOR FUR-BEARERS (COYOTE, RACCOON, SKUNK, FOX, BOBCAT, LYNX AND WOLVERINE) ARE GIVEN ON PAGE 9.



PHEASANT COCKS ONLY

Oct. 11 - Nov. 16 2 (6)



REGION 1, SPECIAL AREAS, CLOSED AREAS, NO SHOOTING AREAS



Map A1 Courtenay-Campbell River Special Area (situate in M.U. 1-6) The discharge of rifles or shotguns with single projectiles is prohibited.

The special session for artiletiess Mule (Black-tailed) Deer shall be from No. 1 to Nov. 16: Beg Limit 3(1)

REGION 1, SPECIAL AREAS, CLOSED AREAS, NO SHOOTING AREAS



Map A6 Saanich Peninsula Special Deer Hunting Area (M.U. 1-1)

The open season for resident bow hunting only is August 15. 1980 to February 28, 1981 in North Saanich, Central Saanich and Saanich Municipalities by special permit only. Permits may be obtained from Municipal Police Stations, the R.C.M.P. in Sidney, and the Fish and Wildlife Branch in Victoria. The permit is required in addition to all hunting and species licences. There is no bag limit and deer of any sex and age may be taken.

O NO SHOOTING AREA

1 Humphack Rd

3 Kangaroo Rd.

5 E. Sooke Rd.

Sooke R

De Mamiel Cr.

6 Gillespie Rd.

Young Lake Rd.

8 Otter Point Rd.

9 Kemp Lake Rd.

4 Rocky Pt. Rd.

2 Sooke Rd.

O NO SHOOTING and NO HUNTING AREA

SHOTGUNS WITH SHOT ONLY AREA

-Todd Cr C. N. R.R.

> Matheson Lake Park



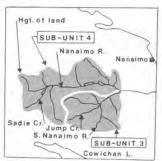
Map A2 White River Deer Closed Area (situate in M.U. 1-

There is no open season on Antlerless Mule (Black-tailed)

Sluggett Pt.

Municipal

bdry

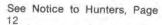


Man A3 Nanaimo River Soecial Area (situate in M.U. 1-5) Mule Deer open sensors Sub-unit as

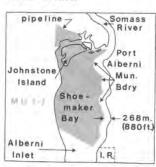
- 1. Bucks with 3 or more prongs on at least one untier Sept 5 - Nov. 30
- 2 Bucks with spike antiers (endorsement required); Sept. 27 - Nov. 30
- 3 Euchs with 2 or more prongs on at least one antier Nov. 15 - Nov. 30
- d Antieriess deer (endorsement required) Nav. 20 -Dec 14



- 1 Bucks (no soller restriclions), Sept. 6 - Nov. 30
- 2. Bucks with 2 or more prongs on al least one antier Dec 1 - Dec 14
- 3 Antieriess deer rendorsement required); Nov 22 - Dec. 14



Hunters are reminded that the antlers must remain attached to the carcass.



Map A7 Shoemaker Bay - No Hunting Area, November 1 to June 30 (situate in M.U. 1-7)



Map A4 Klinsklini Mountain Gost Closed Area (silingle in M.U. T-15).



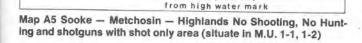
Map A8 Nanaimo Special Area (situate in M.U. 1-5) Shotguns with shot only.

Galiano I.

Saltspring



Map A9 Mayne Island No Shooting Area (situate in M.U. 1-1)



300 m. (1,000 ft.)

EAN R.R.

Goldstream

Park

CANADA

Saturna

S. Pender

MERT

Mayne I.

REGION 1, SPECIAL AREAS, CLOSED AREAS, NO SHOOTING AREAS



Map A10 Ganges No Shooting Area (situate in M.U. 1-1)



Map A11 Protection Island No Shooting Area (situate in M.U. 1-5)



Map A12 Englishman River No Shooting Area (situate in M.U. 1-5)



Map A13 Cowichan Bay No Shooting Area (situate in M.U. 1-4)



Map A14 Cowichan Lake No Shooting Area (situate in M.U. 1-4)



Map A15 Cherry Point No Shooting Area (situate in M.U.



Map A16 Nanaimo No Shooting Area (situate in M.U. 1-5)



Map A17 Nanaimo No Shooting Area (situate in M.U. 1-5)



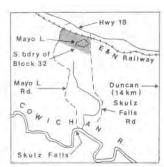
Map A18 Pacific Rim National Park No Hunting and No Shooting Area (situate in M.U. 1-8)



Map A19 Pacific Rim National Park No Hunting and No Shooting Area (situate in M.U. 1-3, 1-8)

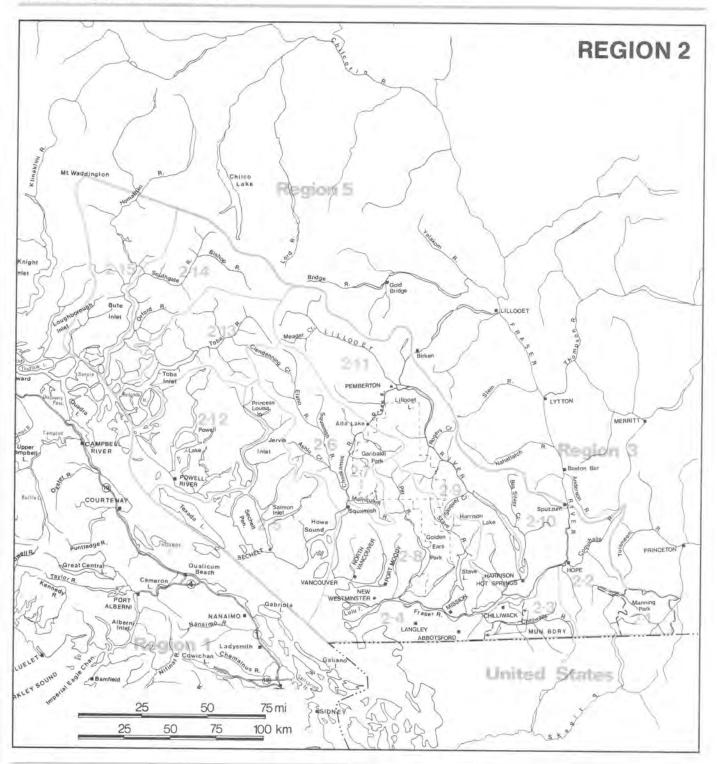


Map A20 West Coast National Park No Hunting and No Shooting Area (situate in M.U, 1-3)



Map A21 Mayo Lake No Shooting Area (situate In M.U. 1-4)

REGION 2, LOWER MAINLAND



REGION 2, LOWER MAINLAND - OPEN SEASONS

REGION 2 - LOWER MAINLAND

Regional Headquarters — 4240 Manor Street, Burnaby District Offices — Chilliwack, Hope, Maple Ridge, Pemberton, Powell River, Sechelt, Squamish. Surrey.

MAJOR REGULATION CHANGES

(1) their (Biggs-triber) Deer An increased bug limit is being appear on Texade Island. History are reminded that a third deer within Region 3, may profy be taken from the area. Funders should not the professional appears to and

(2) Carriera Ucina. Septembr Canada Godae permit is not longer required for the hunting of Canada Godae in M.I. C 2-4 and 2-8.

(3) no manking ween Tim hainting of any wildlife species (5 profitbace in Dimiter Lot 495 (near May Rey in M.L. 2-A). See Map B)

(4) For There's no agen reason on For it Ringing ?

BAG LIMITS

Deer: Unless otherwise indicated, the season bag limit for Mule (Black-tailed) Deer shall be two (2) of which one may be antierless.

Grouse: The daily aggregate bag limit for Blue, Spruce (Franklin) and Ruffed Grouse is ten (10).

COMPULSORY REPORTING

It is mandatory for all Mountain Sheep, Mountain Goat, Grizzly Bear, Cougar and Caribou to be inspected. Designated compulsory check centres are Burnaby, Surrey, Powell River, and Chilliwack. These animals may be checked at all other District Offices by appointment only. See Page 7 for those portions of an animal which are required.

NOTICE TO HUNTERS

(1) Fraser Valley Special Area — Hunters should take note of the special licence area in the Fraser Valley. Information is provided on detailed Map B11. A special Fraser Valley brochure with further information on open areas is available when licences are purchased. These special licences will be available through the Regional Fish and Wildlife Branch office, Government agents and selected private outlets (to be announced). For further information contact the Burnaby office, Fish and Wildlife Branch, 8:30 - 4:30, Monday to Friday (Phone 435-4137).

(2) Limited Entry Hunting — Hunters should take note of the Limited Entry Hunting applies on Place 9

ited Entry Hunting section on Page 8.

(3) There is no hunting in M.U. 2-1 (Manning Park).

(4) CONVENTION ON INTERNATIONAL TRADE — Export permits will be issued for Bighorn Sheep, Grizzly Bear, Cougar, Lynx, Bobcat and Wolf from the Burnaby Fish and Wildlife Branch office and an appointment is necessary at the Chilliwack district office. See Convention on International Trade section on Page 7.

(5) BLACK BRANT REGULATIONS — In that portion of M.U. 2-4 lying west of a line drawn south from Benson Road to the permanent range marker on the International Boundary that is situated approximately 1260 meters (1400 yards) east of the shore at

Boundary Bay, no person shall:

a) place a flock or set of Brant decoys within 180 meters (200 yards) of any other flock or set of Brant decoys;

b) set out a flock or set of Brant decoys that exceeds fifty (50) in number:

c) use more than one blind for each flock or set of Brant decoys; and

d) set out more than one flock or set of Brant decoys; such blind to contain no more than five persons at any one time.

(6) No Shooting Areas: Hunters should note the Highway No Shooting Areas as outlined on page 8.

PARKS AND RECREATION AREAS

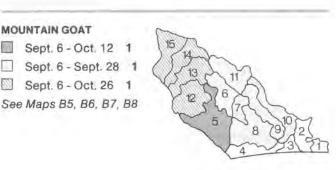
The following Parks and Recreation areas are only open to the discharge of firearms from Sept. 6 to June 14 during a lawful game hunting season. Parks and Recreation areas not listed are closed to hunting and closed to the discharge of firearms.

Copeland Islands Marine Park (shotguns only) (M.U. 2-12) Desolation Sound Marine Recreation Area (M.U. 2-12) Garibaldi Park (M.U. 2-7, 2-8, 2-9) See Map B16 International Ridge Recreation Area (M.U. 2-3) Mount Judge Howay Recreation Area (M.U. 2-8) (See Map B8) Skagit Valley Recreation Area (M.U. 2-2) Skookumchuck Narrows Park (shotguns only) (M.U. 2-5) Smuggler Cover Marine Park (shotguns only) (M.U. 2-5)

OPEN SEASONS







REGION 2, LOWER MAINLAND - OPEN SEASONS

BLACK BEAR

Sept.6-Dec.31;1980 April 1-June15:1981



PTARMIGAN

Sept. 6 - Nov. 30 5 (15)



COUGAR

April 1 - Mar. 31

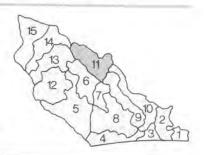


DUCKS, COOTS, COMMON SNIPE

Sept. 22 - Dec. 26

Oct. 11 - Jan. 25

Bag Limits: Ducks: 8 (16) Coots: 10 (20) Common Snipe: 10 (20) See Map B1, B2



WOLF

April 1 - Mar. 31 3



CANADA GEESE

Sept. 22 - Dec. 26 5 (10)

Oct. 11 - Jan. 25 5 (10)

Oct. 20 - Nov. 30 2 (4)

See Provincial Daily Bag Limit for Geese, Page 6. See Maps B1, B2



GROUSE (Blue, Spruce [Franklin] and Ruffed)

Sept. 6 - Nov. 30 10 (30)



SNOW GEESE ROSS' GEESE

Oct. 11 - Nov. 30

Jan. 25 - Mar. 10 5 (10)

See Provincial Daily Bag Limit for Geese, Page 6. See Maps B1, B2



PHEASANT

Cocks only
Oct.11- Nov.11 2 (6)

Hunting permitted from one half hour before sunrise to to one half hour after sunset.
See Map B9



BLACK BRANT

Mar. 1 - Mar. 10 3 (6)

See Provincial Daily Bag Limit for Geese, Page 6. See Map B1, B2



REGION 2, LOWER MAINLAND - OPEN SEASONS

BAND-TAILED PIGEONS



FUR-BEARERS: OPEN SEASON FOR FUR-BEARERS (COYOTE, RACCOON, SKUNK, FOX, BOBCAT, LYNX AND WOLVERINE) ARE GIVEN ON PAGE 9.

REGION 2, SPECIAL AREAS, CLOSED AREAS, NO SHOOTING AREAS



Name and Automatic State of St

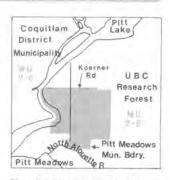


Map B2 Boundary Bay No Hunting and No Shooting Area (situate in M.U. 2-4) Hunting or the discharge of firearms is prohibited from Nov. 7 to Feb. 28.



Map B3 Pitt Polder No Shooting and No Hunting Area (year round closure) Pitt Polder Public Shooting Area (from Oct. 11 - Jan. 25 only) Shotguns with shot only.

Area (from Oct. 11 - Jan. 25 only) Shotguns with shot only. Hunting permitted only on Saturdays, Sundays and Wednesdays. See also Map B4.



Map B4 Pitt Polder No Shooting Area (situate in M.U. 2-8) The use of shotguns with shot only is permitted from Sept. 1 -Jan. 31. See also Map B3.



Map B5 Goat Island Mountain Goat Closed Area (situate in M.U. 2-12)



Map B6 Howe Sound Mountain Goat Closed Area (situate in M.U. 2-8)



Map B7 Ashlu — Squamish — Ryan Rivers Mountain Goat Closed Area (situate In M.U. 2-6, 2-11)



Map B8 Stave — Mt. Judge Howay Mountain Goat Closed Area (situate in M.U. 2-8)

REGION 2, SPECIAL AREAS, CLOSED AREAS, NO SHOOTING AREAS



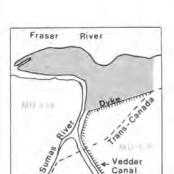
Map B9 Fraser Valley Pheasant Closed area (situate in M.U. 2-4, 2-8)



Map B10 Bowen Island No Shooting Area (situate in M.U. 2-5)

Special Bow and Arrow Season (Crossbows prohibited). Bucks: Sept. 6 to Dec. 14; Jan. 3 to Jan. 25. Antlerless: Oct. 4 to Dec. 14;

Antierless: Oct. 4 to Dec. 14 Jan. 3 to Jan. 25. Bag Limit: 2(1).



Map B13 McGillivray Creek Wildlife Sanctuary (situate in M.U. 2-4)

No Hunting, trapping or discharge of firearms.



Map B15 Keats Island Closed to discharge of rifles or shotguns with rifled slugs.



Map B16 Garibaldi Park (situate in M.U. 2-6, 2-7, 2-8, 2-9)

Within the Park the discharge of firearms and hunting is prohibited within the watersheds of Green River (including Wedge Creek and Fitzsimmons Creek), Cheakamus River, Cheekeye Creek and Mamquam River and within the Black Tusk Nature Conservancy Area, Within the remainder of the Park, the discharge of firearms is prohibited between January 1 and August 31.



Map B11 Fraser Valley Special Area (situate in M.U. 2-4, 2-8) All persons hunting within those portions of M.U.'s 2-4 and 2-8 known as the Municipalities of Richmond, Delta. Surrey (including offshore areas), Langley, Abbotsford, Matsqui, Chilliwack, Maple Ridge, Pitt Meadows and Mission are required to purchase a Fraser Valley Special Area Hunting Licence (\$5.00) in addition to other Provincial licences and for hunting migratory game birds, the Migratory Bird Licence. Evidence of \$100,000 Public Liability and Property Damage insurance valid while in the field for the regular hunting season will be required.



Map B12 Reifel Island Bird Sanctuary (situate in M.U. 2-4) No hunting, trapping or discharge of firearms.



Map B14 Serpentine Wildlife Management Area (situate in M.U. 2-4)

Sanctuary — no hunting, trapping or discharge of firearms.



Map B17 Provincial Gaol Camp No. 1. No Shooting Area (situate in M.U. 2-3)



Map B18 Buntzen Lake No Shooting Area (situate in M.U. 2-8)

REGION 2, SPECIAL AREAS, CLOSED AREAS, NO SHOOTING AREAS



Map B19 U.B.C. Endowment Lands No Shooting Area (situate in M.U. 2-8)



Map B20 Elbow Lake No Shooting Area (situate in M.U. 2-9)



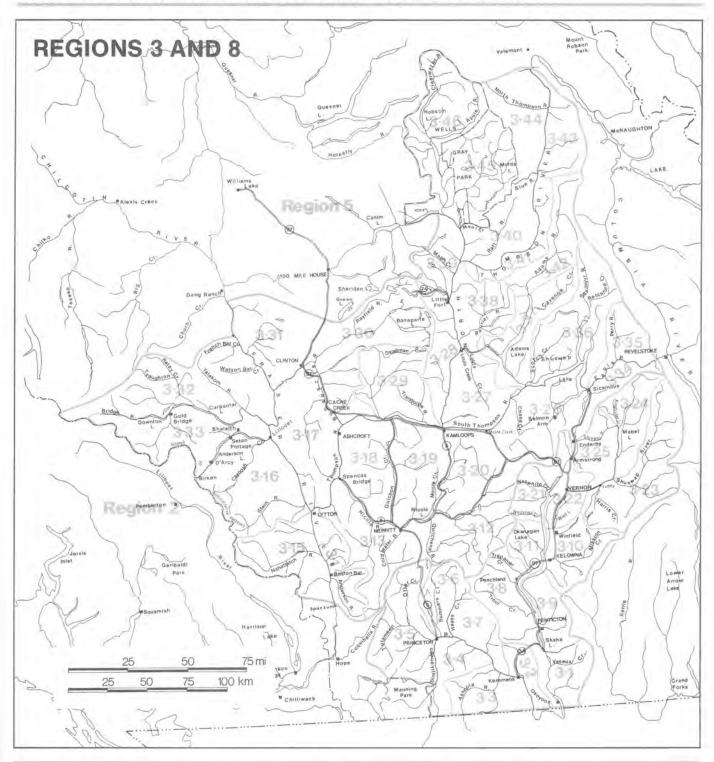
Map B21 Desolation Sound Marine Park and Recreation Area (situate in M.U. 2-12) Hunting only permitted in Recreation Area.

ADVICE TO HUNTERS

Record of Hunt

Many hunters are interested in recording their hunting experiences. The Fish and Wildlife Branch is also interested in such information and each year mails out Hunter questionnaires and requires compulsory checks and reports on certain harvested game. We, therefore, recommend each hunter keep a record of his hunts as indicated below, and that he keep this brochure until April 1981 as an aid to completing his Hunter Questionnaire.

M.U.	Nearest River or Stream	Species Hunted	# Days Hunted	If Successful, Sex and Age of Kill	Date of Kill Month/Day
	-				



REGION 8, OKANAGAN

REGION 8 - OKANAGAN THE UNITED TO BE A TO THE STATE OF TH

Regional Headquarters - 257 Brunswick Street, Penticton District Offices - Grand Forks, Kelowna, Princeton, Vernon

MAJOR REGULATION CHANGES

- (1) A standard opening date of Sept. 10 Hus bean implemented to most court sollations in Region 8
- (2) The Summer and Archimete Muse Line reproduct M.U. 3.8 cm. bow's distillent immed.
- (3) Divestraws are problemated from the demand the Diver E Amply meanons

BAG LIMITS

Deer: M.U.'s 3-1 to 3-11 and 3-21 to 3-25: The second limit to a second Is one (1) (either a Wule (Bess-haine) Dear or a White-tailed Deer)

M.U.'s 4-10 to 4-13: The aggregate bag limit for Mule (Black-tailed) Deer and White-tailed Deer is two (2): only one may be antierless.

Grizzly Bear: In M.U.'s 4-10 to 4-13, no person shall hunt for or take more than one (1) Grizzly Bear in any five (5) year period commencing on the year of his last reported Grizzly Bear kill. This regulation shall apply commencing April 1, 1978.

Grouse: The daily aggregate bag limit for grouse (Blue, Spruce (Franklin), and Ruffed) is five (5).

COMPULSORY REPORTING

It is mandatory for all Mountain Sheep, Mountain Goat, Grizzly Bear, Cougar and Caribou to be inspected. The Designated Compulsory Check Centre is Penticton. These animals may be checked at all other District Offices by appointment only.

SNOWMOBILE RESTRICTION

The use of snowmobiles to hunt wildlife is prohibited in Region 8.

NOTICE TO HUNTERS

- (1) Hunters are requested to report (call collect 493-2714, weekdays 8:30 to 12:00, 1:00 to 4:30) the harvesting of any deer in M.U.'s 3-1, 3-2, 3-8 and 3-9.
- (2) Convention on International Trade Export permits will be issued for Bighorn Sheep, Grizzly Bear, Cougar, Lynx, Bobcat and Wolf from the Penticton, Grand Forks and Vernon Fish and Wildlife Branch offices. See Convention on International Trade section on
- (3) White-tailed Jackrabbit, Mountain Cottontail and Yellow Badger are protected under authority of the Wildlife Act (hunting is prohibited).
- (4) No Shooting Areas: Hunters should note the Highway No Shooting Areas as outlined on Page 8.

PARKS AND RECREATION AREAS:

The following Parks and Recreation areas are only open to the discharge of firearms from 550 10 to June 14 during a lawful game hunting season. Parks and Recreation areas not listed are closed to hunting and closed to the discharge of firearms. Cathedral Park (M.U. 3-3)

Contro Lusio Park (M.L.I. 4-13) Similary CER-

Darke Lake Park (M.U. 3-8) Deadman Lake Park (shotguns only) (M.U. 3-1) Eneas Lake Park (M.U. 3-8)

Keremeos Columns Park (M.U. 3-2)

Nickel Plate Park (M.U. 3-7) Okanagan Mountain Park (M.U. 3-9)

REGION 3, THOMPSON - NICOLA

REGION 3 — THOMPSON - NICOLA

Regional Headquarters - 1959 E. Trans-Canada Highway, Kam-

District Offices - Clearwater, Clinton, Lillooet, Merritt, Salmon Arm

MAJOR REGULATION CHANGES

- (1) Carbon. Then shall be to open an in a carron in it is in
- (2) SHEWARD ISSUED SO SOMMEDIBLE (FORMAL AND THE BIRDING DIRECTOR WILL BUSE

BAG LIMITS

Deer: The bag limit for male Deer is one (either a Mule (Blacktailed) Deer or a White-tailed Deer). The bag limit for antlerless Deer is one (either a Mule (Black-tailed) Deer or a White-tailed Deer).

Grouse: The daily aggregate bag limit for grouse (Blue, Spruce (Franklin), Ruffed, Sharp-tailed Grouse and Ptarmigan) is ten (10) through the season. The possession limit is three times the daily limit provided that the daily limit is not exceeded for any one species.

COMPULSORY REPORTING

It is mandatory for all Mountain Sheep, Mountain Goat, Grizzly Bear, Cougar and Caribou to be inspected. Designated Compulsory Check centres are Kamloops and Cache Creek. These animals may be checked at all other District Offices by appointment only.

NON-RESIDENTS

Mountain Sheep are not open to non-resident hunting in M.U.'s 3-17 and 3-31.

SNOWMOBILE RESTRICTION

The use of snowmobiles to hard wildlife as a second on the solution

NOTICE TO HUNTERS

- (1) Hunting is prohibited in M.U. 3-45 (Murtle Lake Nature Conser-
- (2) Convention on International Trade Export permits will be issued for Bighorn Sheep, Grizzly Bear, Cougar, Lynx, Bobcat and Wolf from the Kamloops Fish and Wildlife Branch office. See Convention on International Trade section on Page 7.
- (3) Hunters should note that hunting, trapping and the discharge of firearms is prohibited within the Tunkwa Lake Wildlife Sanctuary. The area is designated as the largest island in Tunkwa Lake (M.U. 3-18).
- (4) Yellow Badger are protected under authority of the Wildlife Act. (Hunting is prohibited).

REGIONS 3 & 8, THOMPSON-OKANAGAN — OPEN SEASONS

PARKS AND RECREATION AREAS

The following Parks and Recreation areas are only open to the discharge of firearms from Sept. 15 to June 14 during a lawful game hunting season. Parks and Recreation areas not listed are closed to hunting and closed to the discharge of firearms.

Big Bar Lake Park (M.U. 3-31)

Chasm Park (M.U. 3-30)

Cinnemousen Narrows Park (M.U. 3-26, 3-36)

Downing Park (M.U. 3-31)

Marble Canyon Park (M.U. 3-17)

Niskonlith Lake Recreation Area (M.U. 3-27)

Pennask Recreation Area (M.U. 3-12)

Spahats Creek Park (M.U. 3-40)
Wells Gray Park (M.U. 3-46)

MULE (Black-tailed) DEER and WHITE-TAILED DEER

Bucks: Sept. 1 - Dec. 14 1

☐ Bucks: Sept. 22 - Dec. 14 1

Bucks: Sept. 10 - Oct. 31 1



MULE (Black-tailed) DEER and WHITE-TAILED DEER

Bucks: Sept. 22 - Nov. 21 and Dec. 1 - Dec. 14

Bucks: Sept. 22 - Nov. 16

See Map C1



OPEN SEASONS

MULE (Black-tailed) DEER and WHITE-TAILED DEER

Bow and arrow season (Crossbow prohibited)

Either sex: Sept. 1 - Sept. 9 1 (1) Nov. 16 - Nov. 30

Either sex: Sept. 1 - Sept. 9

Nov. 1 - Nov. 15 1 (1



MULE (Black-tailed) DEER and WHITE-TAILED DEER

Antlerless: Nov. 1 - Nov. 16 1

Antlerless: Oct. 15 - Oct. 31 1

*No open season for antierless deer in that portion of M.U. 3-29 as shown in Map C1



MULE (Black-tailed) DEER and WHITE-TAILED DEER

Bucks: Sept. 10 - Nov. 15 1

Bucks: Sept. 1 - Oct. 31 1

* Bucks: Sept. 10 - Oct. 15 1

*Open only for bucks having 4 or more points (tines) on at least one antler (the brow tine is not included). The antlers must accompany the species licence.



MOOSE

Bulls: Sept. 22 - Nov. 5 Antlerless: Nov. 1 - Nov. 5 (1)

☐ Bulls: Sept. 22 - Sept. 28 1

Bulls: Sept. 22 - Nov. 16 Antlerless: Nov. 1 - Nov. 16 (1



REGIONS 3 & 8, THOMPSON-OKANAGAN - OPEN SEASONS

MOOSE

- Bulls: Sept. 22 Nov. 5 1
- * Bulls: Sept. 10 Oct. 15 1
- * Bulls: Sept. 10 Oct. 15 Antlerless: Oct. 21 - Oct. 28

*Moose bulls with at least one branched or palmated antler, the longest of which is longer than the ears or a minimum of 10 inches. The antlers of bull moose must accompany the species licence.



CARIBOU

Bulls only; Sept. 1 - Oct. 15 1



ELK

- Bulls: Sept. 22 Sept. 28 1
- * Bulls: Sept. 10 Nov. 15 1
- * Bulls: Sept. 10 Oct. 31 1
- *Bulls with at least one branched antler. A branched antler is one with at least three tines (points) each of which is at least 3 inches in length. The antlers of Bull elk must accompany the species licence. See line diagram on Page 32.



Sept. 10 - Oct. 31 1 See Maps C12, C13



MOUNTAIN SHEEP Rams only

Rams only Full curl or greater

Sept. 22 - Oct. 5 1



GRIZZLY BEAR

April 1 - June 15: 1

See Page 34, for Grizzly Bear seasons in M.U.'s 4-10, 4-11 and 4-13.



MOUNTAIN SHEEP Rams only

% Curl or greater

- Sept. 22 Oct. 5 1
- Sept. 1 Oct. 26 1
- Sept. 13 Sept. 21 1



BLACK BEAR

- April 1 March 31 2
- April 1 March 31 5



REGIONS 3 & 8, THOMPSON-OKANAGAN - OPEN SEASONS

BLACK BEAR

- Sept. 1 Dec. 31 2
- Sept. 1 Dec. 31: 1980 , April 1 - June 15: 1981
- Sept. 22 Dec. 31: 1980 April 1 - June 14: 1981

See Page 34, for Black Bear seasons in M.U.'s 4-10 to 4-13.



GROUSE (Blue, Spruce (Franklin), and Ruffed)

- Sept. 15 Oct. 15 5 (15) Oct. 16 - Dec. 14 10 (30)
- Sept. 10 Nov. 15 5 (15)
- Sept. 10 Oct. 31 5 (15)

See Page 24, for aggregate bag limits. See Page 35, for grouse seasons in M.U.'s 4-10 to 4-13.



COUGAR

- April 1 March 31 1
- April 1 March 31 2
- April 1 March 31 3



PHEASANT

- Gocks only: Oct. 11 Nov. 15 3 (9)
- Cocks only: Oct. 11 Nov. 15 2 (6)
- Cocks: Oct. 11 Nov. 15
 Hens: Nov. 1 Nov. 15
 Daily Limit: 2 (only 1 hen)
 Possession Limit: 6
 (only 3 hens)

Hunting is only permitted from 8:00 a.m. to 4:00 p.m.



COUGAR

- Dec. 1 March 31 1
- Dec. 1 Jan. 31 1
- Dec. 1 Feb. 28 1

See Page 34, for Cougar seasons in M.U.'s 4-10 to 4-13.



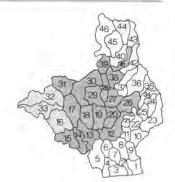
SHARP-TAILED GROUSE

Sept. 15 - Dec. 14 5 (15)



WOLF

- April 1 March 31 3
- Sept. 22 Feb. 28 1
- Sept. 1 Feb. 28 1



PTARMIGAN

- Sept. 1 Oct. 31 5 (15)
- Sept. 10 Nov. 15 5 (15)
- Sept. 10 Oct. 31 5 (15)

See Page 35, for Ptarmigan seasons in M.U.'s 4-10 to 4-13



REGIONS 3 & 8, THOMPSON-OKANAGAN - OPEN SEASONS

PTARMIGAN

- Sept. 1 Dec. 14 5 (15)
- Sept. 15 Dec. 14 5 (15)



CANADA GEESE

- Sept. 22 Dec. 26 5 (10)
- Sept. 22 Jan. 5 5 (10)

See Provincial Daily Bag Limit for Geese, Page 6.

See Page 35, for season in

M.U.'s 4-10 to 4-13.



PARTRIDGE - HUNGARIAN

- Oct. 4 Dec. 21 3 (9)
- * Oct. 11 Nov. 15 5 (15)
- *Hunting is only permitted from 8:00 a.m. to 4:00 p.m.



DUCKS, COOTS, WHITE-FRONTED GEESE, SNOW GEESE, ROSS'

GEESE, COMMON SNIPE

Sept. 22 - Dec. 26

Bag Limit:

Ducks: 8 (16) Coots: 10 (20)

White-Fronted Geese: 5 (10)

Snow Geese: 5 (10) Ross' Geese: 5 (10) Common Snipe: 10 (20)

See Provincial Daily Bag Limit for

Geese Page 6.

See Page 35, for seasons in

M.U.'s 4-10 to 4-13.



- Oct. 11 Nov. 15 5 (15)
- Oct. 4 Dec. 21 8 (24)
- *Hunting is only permitted from 8:00 a.m. to 4:00 p.m.



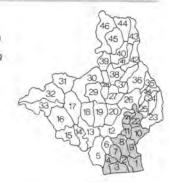
MOURNING DOVES

Sept. 1 - Nov. 30 10 (20)



QUAIL

- * Oct. 11 Nov. 15 10 (30)
- *Hunting is only permitted from 8:00 a.m. to 4:00 p.m.



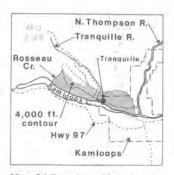
REGIONS 3 & 8, THOMPSON-OKANAGAN — OPEN SEASONS

BAND TAILED PIGEONS Sent 1 to Del 26 10 (20)



FUR-BEARERS: OPEN SEASONS FOR FUR-BEARERS (COYOTE, RACCOON, SKUNK, FOX, BOBCAT, LYNX AND WOLVERINE) ARE GIVEN ON PAGE 9.

REGION 3, SPECIAL AREAS, CLOSED AREAS, NO SHOOTING AREAS

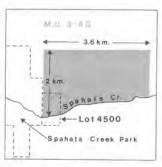


Map C1 Dewdrop/Mara Mountain Recreation Area (situate in M.U. 3-29) Mule (Blacktailed) Deer and White-tailed Deer. Bucks only.

Season: Sept. 22 to Oct. 31. Bag Limit: one.



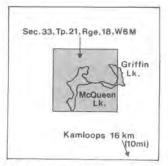
Milp C2 Roderick Halg-Brown Recreation Army Calibrate in 3-37) No Hunting and No Shoot-



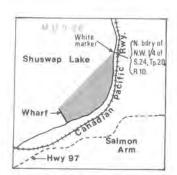
Map C3 Spahats Creek Camp He Hunting and No Shooting Area (situate in M.U. 3-40)



Map C4 Tranquille Farms No. Shooting and No Hunting Area (situate in M.U. 3-29)



Map C5 McQueen Lake No Shooting Area (situate in M.U. 3-20)



Map C6 Salmon Arm No. Shooting and No Hunting Area (situate in M.U. 3-26)



Map C7 Logan Lake No Shoot-Ing Area (situate in M.U. 3-19)



Map C8 Sicamous No Shooting and No Hunting Area (situate in M.U. 3-26)

REGION 3, SPECIAL AREAS, CLOSED AREAS, NO SHOOTING AREAS



Map C9 Minnie Lake No Shooting and No Hunting Area (situate in M.U. 3-12)



Map C10 Kamloops No Shooting and No Hunting Area (situate in M.U. 3-19, 3-20, 3-27 and 3-28)

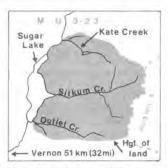


Map C11 Blind Bay No Shooting Area (situate in M.U. 3-26)

REGION 8, SPECIAL AREAS, CLOSED AREAS, NO SHOOTING AREAS



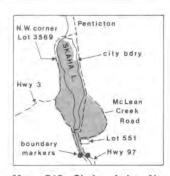
Map C12 Greenbush Lake Mountain Goat Closed area (situate in M.U. 3-23)



Map C13 Kate — Sitkum — Outlet Creek Mountain Goat Closed Area (situate in M.U. 3-23)



Map C14 Okanagan Landing No Shooting and No Hunting Area (situate in M.U. 3-22)



Map C15 Skaha Lake No Shooting and No Hunting Area (situate in M.U. 3-1, 3-8, 3-9)



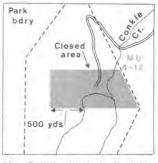
Map C16 Similkameen Mining Co. Ltd. No Shooting and No Hunting Area (situate in M.U. 3-4, 3-5)



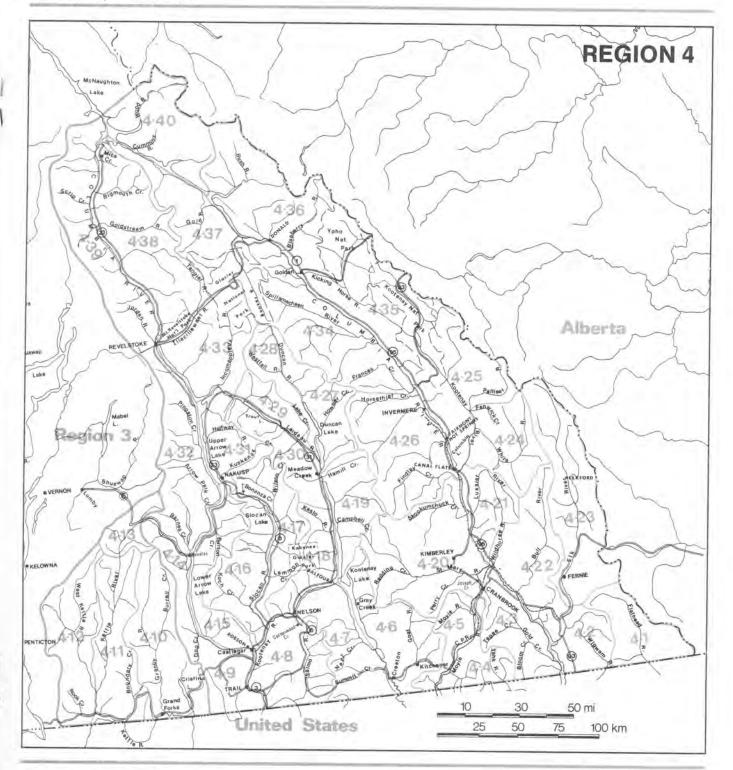
Map C17 Swan Lake No Shooting Area and No Hunting Area (situate in M.U. 3-22)



Map C18 Brenda Mines No Shooting and No Hunting Area (situate in M.U. 3-8)



Map C19 Conkle Lake Park No. Hunting and No Shooting Area (situate in M.U. 4-12)



REGION 4 - KOOTENAY

Regional Headquarters - 310 Ward Street, Nelson District Offices - Cranbrook, Creston, Fernie, Golden, Revelstoke, Invermere, Kimberley, Nakusp, Nelson and Trail

MAJOR REGULATION CHANGES

(1) -c articles alk irelessantes autri con mais income

BAG LIMITS

Grizzly Bear: No person shall hunt for or take more than one (1) Grizzly Bear in any five (5) year period commencing on the year of his last reported Grizzly Bear kill. This regulation shall apply commencing April 1, 1978.

Deer: The aggregate bag limit for Mule (Black-tailed) Deer and White-tailed Deer is two (2); only one may be antlerless.

Moose and Elk: The aggregate bag limit for Moose and Elk is one

Grouse: The daily aggregate bag limit for Grouse (Blue, Spruce (Franklin), and Ruffed) is ten (10).

COMPULSORY REPORTING

It is mandatory for all Mountain Sheep, Mountain Goat, Grizzly Bear, Cougar and Caribou to be inspected. Designated compulsory check centres are Nelson and Cranbrook. These animals may be checked at all other District Offices by appointment only. See Page 7 for those portions of an animal which are required.

SNOWMOBILE AND SNOW VEHICLE RESTRICTIONS

The use of snowmobiles or snow vehicles to:

- (1) hunt wildlife
- (2) transport wildlife, or
- (3) transport hunters to or from the location of wildlife is prohibited in Region 4.

NOTICE TO HUNTERS

- (1) Hunters should take note of the following areas where the operation of all vehicles is prohibited. Contact local Fish and Wildlife Branch offices for details.
 - a) Galloping Hills prohibited from June 1 to Oct. 31
 - b) West of Canal Flats prohibited from Dec. 1 to Mar. 31
 - c) South-east of Elko prohibited from Dec. 1 to Mar. 31
 - d) North-east of Invermere prohibited from Dec. 1 to Mar. 31
 - e) East side of Columbia Lake prohibited from Dec. 1 to Mar.
- (2) Hunters should take note of the following areas where the operation of all motor vehicles to hunt wildlife, transport wildlife or transport hunters to or from the location of wildlife is prohibited beyond vehicular access signs posted in portions of the following drainages:
 - a) Kishinena and Akamina Creeks in M.U. 4-1.
 - b) Mariamana Dronk in the c. 4.3
 - c) Martinus/Lightning Cambridge in Mile
 - d) Baribeau Creek in M.U. 4-20,
 - e) The anthropological and advisory of the control f) Iron Creek in M.U. 4-22.

 - g) Quinn Creek in M.U. 4-22,
 - h) Chaunce, Chief in thu 122

- i) Elk Creek in M.U. 4-24,
- k) Fenwick Creek in M.U. 4-24.
- 1) The middle fork of the White River in M.U. 4-24.
- m) Albert River in M.U. 4-25.
- n) Cross River in M.U. 4-25, and
- o) Moose Creek in M.U. 4-35.

Licenced trappers are exempt from (2) above during the legal trapping season and respecting fur-bearing animals only.

(3) Limited Entry Hunting - Hunters should take note of the Lim-

ited Entry Hunting section on Page 8.

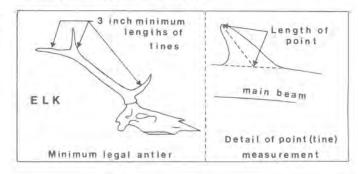
at the above address.

- (4) CONVENTION ON INTERNATIONAL TRADE Export permits will be issued for Bighorn Sheep, Grizzly Bear, Cougar, Lynx, Bobcat and Wolf from the Cranbrook and Nelson Fish and Wildlife Branch offices and an appointment is necessary at the Creston district office. See Convention on International Trade section on Page 7.
- (5) Creston Special White-tailed Deer Season Area See Map D6. (6) Antlerless Deer - An endorsement is mandatory for the hunting of antlerless deer in Region 4. Applications for endorsements are available August 1, 1980 at Regional and District Fish and Wildlife Branch Offices. The season for endorsement holders is from October 1, 1980 to November 30, 1980. Applications, to be eligible, must be received prior to Sept. 10, 1980 at the Fish and Wildlife Branch Regional Office, 310 Ward Street, Nelson, B.C. Successful applicants will be allowed to harvest only one antierless mule deer or one antierless white-tailed deer in designated Management Units. There is no cost for the antierless endorsement. Further information is available from the Fish and Wildlife Branch
- (7) Anthebrica Ethio in implementally drawners figures in minimizing Forgon is absoluted in Map 111-Applications for all monocommutation available remains and world 1. Official all Reported and Onand Fight and Wildlin offices, Appropriate to be eligible maid by reasoned at the POR and Visibility Truster which, \$16 Ward Street. times ILC, surresing applicable within although this arrest over interiors of during the sensor from Sept. 10-Oct. 10. A special New and office measure for efficient maps institute or from Suns-T-

All applications for sestimament must be received in Netson prior. m- Baptampas 4, Glad NOTE, stantors may only apply for makresignationers within the Har brow Institutions and Institute from Sant.

Del 10 OR his sonn answer from Rev. 10 - Drift 10. Howels no. and in the anticious endotroment. Further information is avail-

(8) No Shooting Areas. Hunters should note the Highway No Shooting Areas as outlined on Page 8.



PARKS AND RECREATION AREAS

The following Parks and Recreation Areas are only open to the discharge of firearms from Sept. 10 to June 15 during a lawful game hunting season. Parks and Recreation Areas not listed are closed to hunting and closed to the discharge of firearms.

Brilliant Terrace Park (M.U. 4-15)

Bugaboo Glacier Park (M.U. 4-34)

Bugaboo Alpine Recreation Area (M.U. 4-24, 4-34)

Cody Coves Park (M.U. 4-18) Drewery Point Park (M.U. 4-7)

Elk Lakes Park (M.U. 4-23)

Elk Lakes Park (M.U. 4-23) Elk Lake Valley Park (M.U. 4-23)

Fry Creek Canyon Recreational Area (M.U. 4-19)

Hamber Park (M.U. 4-40)

Kikomun Creek Park (M.U. 4-22) See Map D12.

Kokanee Glacier Park (M.U. 4-17, 4-18) See Map D11.

Marl Creek Park (M.U. 4-36)

Mount Assiniboine Park (M.U. 4-25)

Nancy Greene Recreation Area (M.U. 4-9)

Norbury Lake Park (M.U. 4-22) See Map D13.

Premier Lake Park (M.U. 4-21) See Map D14.

Ryan Park (M.U. 4-4)

St. Mary's Alpine Park (M.U. 4-20)

Top of the World Park (M.U. 4-21, 4-22) Whiteswan Lake Park (M.U. 4-24)

OPEN SEASONS

MULE (Black-tailed) DEER and WHITE-TAILED DEER

Bow and arrow season (Crossbows prohibited)

Either sex: Sept.1-Sept.9 1 (1)



MULE (Black-tailed) DEER and WHITE - TAILED DEER

■ Bucks: Sept.10 - Nov.30 2

☐ Bucks: Sept.10 - Dec.10 2

Bucks: Sept. 10 - Nov. 15 2

See Map D6

See Notice to Hunter's, Page 32.



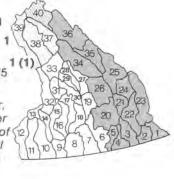
MOOSE

* Bulls: Sept. 10 - Oct. 5 1

* Bulls: Sept. 10 - Oct. 31 1

Bulls: Sept.10 - Nov. 20 1 Antlerless: Oct.15 - Oct.25

*Bulls only with at least one branched or palmated antler, the longest of which is longer than the ears or a minimum of 10 inches. The antlers of bull moose must accompany the species licence.



ELK

* Bulls: Sept. 10 - Oct. 31 1

* Bulls: Sept. 10 - Nov. 5 1

■ Bulls: Sept. 10 - Oct. 31 1

*Bulls only with at least one branched antler. A branched antler is one with at least three tines (points) each of which is at least 3 inches in length. The antlers of bull elk must accompany the species licence. See the line diagram on Page 32.

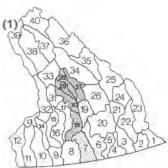
See Map D1

ELK

Bulls: Sept.10 - Oct.31 1 (
Antierless: Sept.15-Sept.20

Bulls: Sept. 10 - Nov. 15 Antierless: Oct. 20 - Oct. 31

■ Bulls: Sept. 10 - Nov. 15 1



MOOSE

* Bulls: Sept. 10 - Oct. 15 1

ELK

** Bulls: Sept.10 - Nov.15 1

Moose bulls with at least one pranched or palmuted unition. See Definition, Page 33.

branched antier. See diagram, Page 32 Antiers must accompany species livence



GRIZZLY BEAR

April 1 - May 20: 1981 1

 Seasons to be announced in March, 1981



MOUNTAIN SHEEP

Rams only Full Curl or Greater

Sept. 10 - Oct. 15 1

* Sept. 10 - Oct. 25 1

*In that portion of M.U. 4-25, east of the Kootenay River the season is from Sept. 10 - Oct. 31,

Bag Limit: one (1)



BLACK BEAR

Sept. 10 - Nov. 30: 1980

April 1 - June 30: 1981

No closed season 2



CARIBOU

■ Bulls: Sept. 10 - Oct. 5 1

See Map D3.



COUGAR

* Dec. 1 - Feb. 28 1

* Dec. 1 - March 10 1

Dec. 1 - March 31 1

Hunmis are requested on the shoot factating cougar, cougar in the company of factating cougars or cougar killens.



MOUNTAIN GOAT

Sept. 15 - Oct. 31 1

In that portion of M.U. 4-37 north and west of Windy Creek the season is from Sept. 15 -Oct. 31.

Bag Limit: one (1) See Map D2



WOLF

Oct. 1 - Feb. 28 1



PHEASANT

* October 15 - Nov. 15

Cocks only Daily Limit: 3 Possession Limit: 6 Season Limit: 12

*The Special Pheasant Licence (\$10) and additional information are available at the Creston, Nelson, Trail and Cranbrook Fish and Wildlife Branch Office.



MOURNING DOVES

Sept. 1 - Nov. 30 10 (20)



FUR-BEARERS: OPEN SEASONS FOR FUR-BEARERS (COYOTE, RACCOON, SKUNK, FOX, BOBCAT, LYNX Sept. 10 - Nov. 15 5 (15) AND WOLVERINE) ARE GIVEN ON PAGE 9.

GROUSE (Blue, Spruce (Franklin), and Ruffed)

Sept. 10 - Nov. 30 10 (30)

PTARMIGAN

Sept. 10 - Nov. 15 5 (15)

Sept. 10 - Nov. 30 10 (30)



DUCKS, COOTS, COMMON SNIPE, SNOW GEESE, ROSS' GEESE

Oct. 1 - Dec. 31

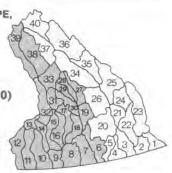
Sept. 10 - Dec. 15

Bag Limits:

Ducks: 8 (16), Coots: 10 (20)

Common Snipe: 10 (20) Snow Geese: 5 (10) Ross' Geese: 5 (10)

See Provincial Daily Bag Limit for Geese, Page 6.



CANADA GEESE WHITE-FRONTED GEESE

Sept. 1 - Nov. 30

Oct. 1 - Dec. 31

Bag Limits:

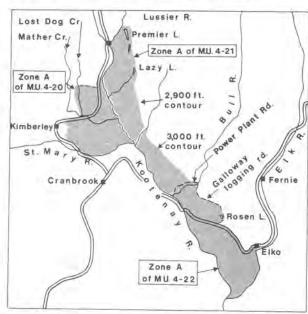
Canada Geese: 5 (10) White-fronted Geese: 5 (10)

See Provincial Daily Bag Limit for Geese, Page 6.

See map D5



REGION 4, SPECIAL AREAS, CLOSED AREAS, NO SHOOTING AREAS

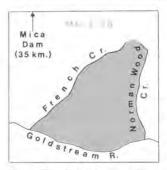


Milp D1 Koolenay Antieriess Elk Endorsement Assas: See Notice to Hunters, Piton 33

Open livesory Sept. 10 - IDct. 10.

Bow and presw provinced Supr 1 - Oct 10

REGION 4, SPECIAL AREAS, CLOSED AREAS, NO SHOOTING AREAS



Mag D2 Goldstraum Street Mountain Gost Closed Ares (situate in M.U. 4-28).



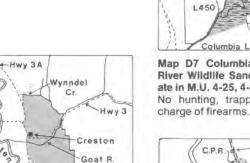
Map D3 Jordan River Caribou Closed Area (situate in M.U. 4 - 39)



Map D4 Revelstoke No Shoot-Ing Area (situate in M.U. 4-38, 4 - 39)



Map D5 Kootenay River Canada Goose Closed Area (situate in M.U. 4-3, 4-20, 4-21, 4-22)



Map D6 Creston Special White-tailed Deer Season Area (situate in M.U. 4-6, 4-7)

Hwy 21

Season: Dec. 15 to Feb. 15. Bag Limit: one of either sex provided that the Regional Bag Limit is not exceeded.

Permits: 300 permits are availfor issuance demand" during regular working hours from the Creston Fish and Wildlife Branch office starting Dec. 1, 1980.

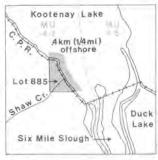


Map D7 Columbia Lake and River Wildlife Sanctuary (situate in M.U. 4-25, 4-26) No hunting, trapping or dis-

Wasa stn. Old bronway Hwy 1 MIL M-17

Map D10 Wasa Slough Wildlife Sanctuary (situate in M.U. 4-21)

No hunting, trapping or discharge of firearms.



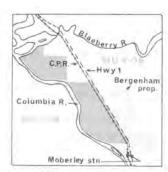
Map D8 Shaw Creek Wildlife Sanctuary (situate in M.U. 4-7)

No hunting, trapping or discharge of firearms.

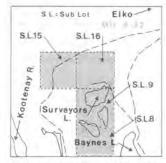


Map D11 Kokanee Glacier Provincial Park (situate in M.U. 4-17, 4-18)

The carrying or possession of firearms is prohibited except from Nov. 1 to Dec. 1.



D9 Bergenham Moberly Marsh Wildlife Sanctuaries (situate in M.U. 4-36) No hunting, trapping or discharge of firearms.



Map D12 Kikomun Creek Park No Hunting and No Shooting Area (situate in M.U. 4-22)

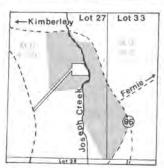
REGION 4, SPECIAL AREAS, CLOSED AREAS, NO SHOOTING AREAS



Map D13 Norbury Lakes Park No Hunting and No Shooting Area (situate in M.U. 4-22)



Map D14 Premier Lake Park No Hunting and No Shooting Area (situate in M.U. 4-21)



Map D15 Cranbrook Sewage Lagoons No Shooting Area (situate in M.U. 4-3, 4-20)



Map D16 Fording River No Shooting and No Hunting Area (situate in M.U. 4-23)



Map D17 Elizabeth Lake No Shooting Area (situate in M.U. 4-3)



Map D18 Pend d'Oreille River No Shooting Area (situate in M.U. 4-8)



Map D19 Reflection (Mirror) Lake No Shooting Area (situate in M.U. 4-35)



Map D20 Fording Coal No Shooting Area (situate in M.U. 4-23)



Map D21 Kaiser No Shooting Area (situate in M.U. 4-23)



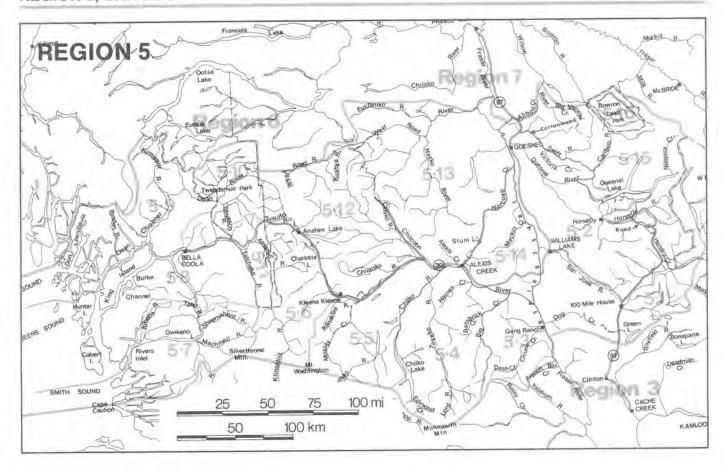
Map D22 Skookumchuck Pulp Mill No Shooting Area (situate in M.U. 4-20)



Map D23 Freeman Creek No Hunting Area (situate in M.U. 4-4)



May D24 Stagleap Fork No. Hunting and No Shooting Area Calinate in M.U. 4-7, 3-8)



REGION 5 - CARIBOO

Regional Headquarters — 540 Borland Street, Williams Lake
District Offices — Alexis Creek, Quesnel, Bella Coola, 100 Mile
House, Williams Lake.

MAJOR REGULATION CHANGES

(1) All persons wishing to hunt antierless deer in M.U. 5-3 must obtain an Antierless Endorsement. See Notice to Hunters.

BAG LIMITS

Deer: The bag limit for Mule (Black-tailed) Deer is one (1). Rabbit: There is no bag limit for rabbit in Region 5.

COMPULSORY REPORTING

It is mandatory for all Mountain Sheep, Mountain Goat, Grizzly Bear, Cougar and Caribou to be inspected. The designated compulsory check centre is Williams Lake. These animals may be checked at all district offices by appointment only. See Page 7 for those portions of an animal which are required.

Special Note: All hunters must present the antiers of Caribou, harvested within Region 5, to a compulsory check center, as listed above.

NON-RESIDENTS

Antierless Mule (Black-tailed) Deer and Antierless Moose are not open to hunting by Non-Residents throughout Region 5.

NOTICE TO HUNTERS

(1) Antierless Deer: An andersmann is manually for the natural of the east of the east of M. I. 2. Applications for intersement the system in at Regional and District Flory and Wilselfe Branch allice upon regulast community. August 1, 1980: The swarp of ander smanl helpers a trum Dot 1 to Crot. 25. Applications, to selligible most be received prior to Sept. 15 at the Fish and William Branch, 540 Boltone Street, Williams Lake.

Successful applicants will be allowed to harvest one antlerless deer in the designated zone. There is no cost for the endorsement and further information is available from the Fish and Wildlife Branch office at the above address (Phone: 392-6261).

(2) Hunters should take note that the operation of all vehicles to transport wildlife or hunters to or from the location of wildlife is prohibited on the Clusko-Thunder Mountain Forest Road (No. 7365) from a point 5 km (3 miles) north of the junction of the Clusko-Thunder Mountain Forest Road and the Clusko River, (Situate in M.U. 5-13). Vehicular access boundary signs will be posted.

REGION 5, CARIBOO - OPEN SEASONS

(3) Hunters should note that the hunting of big game (see definition) is prohibited within .4 km (1/4 mile) of either side of the centre line of the following roads.

a) Cariboo River Forest Development Road (B.C. Forest Service Project No. 6142); Northerly and easterly from the junction of the Cariboo River Development Road and Ladies Creek, and all branch roads leading from said Development Road (Situate in M.U. 5-15).

b) Spanish Lake Road: Northerly and easterly from the junction of the Spanish Lake Road and an unnamed creek which flows westerly into the eastern end of Spanish Lake, and all branch roads leading from said road. (Situate in M.U. 5-15).

c) Michelle Creek, Michelle-Baezaeko and Michelle-Coglistiko Roads (B.C. Forest Service Project No. 7672); Southerly and westerly from the junction of the Michelle Creek Road and Michelle Creek, and all branch roads leading from the Michelle, Michelle-Baezaeko and Michelle-Coglistiko roads. (Situate in M.U. 5-13)

d) Alex Graham - Palmer Lake Road (B.C. Forest Service Project No. 5265): Northerly and Westerly from kilometre 46.

e) Clusko - Thunder Mountain Road (B.C. Forest Service Project No. 7356): westerly and northerly from the junction of the Clusko-Thunder Mountain Road and the Alex Graham -Palmer Lake Road, to the junction of the Clusko - Thunder Mountain Road and the Clusko River.

(4) There is no hunting permitted in M.U. 5-16 (Bowron Lake Provincial Park).

(5) The hunting of any wildlife species in the Rainbow Nature Conservancy Area is prohibited. See Map E7.

(6) Limited Entry Hunting - Hunters should take note of the Limited Entry Hunting section on Page 8.

(7) CONVENTION ON INTERNATIONAL TRADE - Export permits will be issued for Bigharn Sheep, Grizzly Bear, Cougar, Lynx, Bobcat and Wolf from the Williams Lake Fish and Wildlife Branch office. See Convention on International Trade section on Page 7.

(8) Hunters should note that between March 1 and August 31, hunting, trapping and the discharge of firearms is prohibited within the Stum (Pelican) Lake Wildlife Sanctuary. The area includes all of Stum Lake below the high water mark including all of the islands (M.U. 5-13).

(9) No Shooting Areas: Hunters should note the Highway No Shooting Areas as outlined on Page 8.

PARKS AND RECREATION AREAS

The following Parks and Recreation Areas are only open to the discharge of firearms from Sept. 10 - June 14 during a lawful game hunting season. Parks and Recreation Areas not listed are closed to hunting and closed to the discharge of firearms.

Bull Canyon Recreation Area (M.U. 5-13) Green Lake Park (M,U. 5-1)

Horsefly Lake Park (M.U. 5-2)

White Pelican Park (M.U. 5-13)

NOTE: Tweedsmuir Park:

Within Tweedsmuir Park the open seasons for Mountain Goat, Black Bear, Wolf and Ptarmigan shall commence Sept. 1, 1980.

MULE (Black-tailed) DEER

- Bucks: Sept. 10 Nov. 20 Antlerless: Oct. 11 - Oct. 19 ☐ Bucks: Sept. 10 - Nov. 2 1
- Bucks: Sept. 10 Nov. 20 Antlerless; Oct. 11 - Oct. 17

See Map E15

MULE (Black-tailed) DEER

- Bucks: Sept. 10 Nov. 20
- Bucks: Nov. 29 Dec. 14
- Antlerless: See Map E1
- *Open only for Deer having 4 or more tines (points) per antler, excluding the brow tine. Antler tines must be at least 10 centimeters (4 inches) in length. The head and antlers must remain attached to the carcass.

MOOSE

- Bulls: Sept. 10 Oct. 22 Antlerless: Oct. 18 - Oct. 22
- Bulls: Sept. 10 Oct. 19
- Bulls: Sept. 10 Nov. 20 Antlerless: Oct. 11 - Oct. 17 1 (1)

MOOSE

- Bulls: Sept. 10 Nov. 20 Antlerless; Oct. 11 - Oct. 19
- ☐ Bulls: Sept. 10 Nov. 20 Antlerless: Oct. 11 - Oct. 24

See Map E15

MOUNTAIN SHEEP

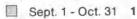
Rams Only 3/4 Curl or greater

Sept. 1 - Oct. 21



MOUNTAIN GOAT

Mountain Goat are sensitive to harvest. Hunters are requested to select male Mountain Goat when hunting.



Sept. 1 - Oct. 15 1

See Maps E2, E3, E4, E5, E6



COUGAR

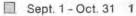
April 1 - March 31 2

Nov. 21 - March 31 2



CARIBOU

Caribou are being managed as a trophy species. Hunters are requested to select large male caribou when hunting.



Sept. 10 - Oct. 23 1



GROUSE (Blue, Spruce (Franklin) and Ruffed)

Sept. 13 - Nov. 20

Bag Limit: 10 of each (30 of each)



The antlers and lower jaw of all Caribou taken in Region 5 must be submitted to a Fish and Wildlife Branch office in Region 5.

GRIZZLY BEAR

April 1 - May 31: 1981 1

Oct. 1 - Nov. 20: 1980

To be announced

April 1 - May 31: 1981



SHARP-TAILED GROUSE

Sept. 13 - Nov. 20 6 (18)



BLACK BEAR

Sept. 1 - Dec. 31: 1980 April 1 - June 30: 1981

April 1 - March 31 2



PTARMIGAN

Sept. 1 - Oct. 31 10 (30)



WOLF

April 1 - March 31 3

Sept. 1 - March 31 3



PHEASANTS

Sept. 13 - Nov. 20

Daily Limit: 3 (only 1 hen) Possession Limit: 9 (only 3 hens)



Sept. 27 - Nov. 20 8 (24)



REGION 5, CARIBOO - OPEN SEASONS

DUCKS, COOTS, SNOW GEESE, ROSS' GEESE, WHITE-FRONTED GEESE, CANADA GEESE, COMMON SNIPE

Sept. 15 - Dec. 15

Bag Limits:

Ducks: 8 (16), Coots: 10 (20)

Snow Geese: 5 (10) Ross' Geese: 5 (10)

White-fronted Geese: 5 (10)
Canada Geese: 5 (10)
Common Snipe: 10 (20)

See Provincial Daily Bag Limit

for Geese, Page 6.



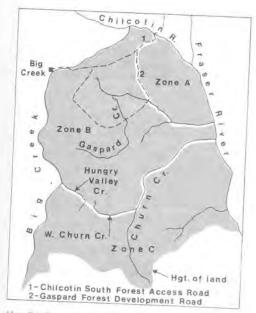
BAND-TAILED PIGEONS

Sept. 1 - Oct. 26 10 (20)



FUR-BEARERS: OPEN SEASONS FOR FUR-BEARERS (COYOTE, RACCOON, SKUNK, FOX, BOBCAT, LYNX AND WOLVERINE) ARE GIVEN ON PAGE 9.

REGION 5, SPECIAL AREAS, CLOSED AREAS, NO SHOOTING AREAS



Map E i Gaspard Antiertess Deer Endorsement Area: See Notice to Hunters, Page 36.



Map E2 Perkins Peak Mountain Goat Closed Area (situate in M.U. 5-5, 5-6)



Map E3 Goose Range Mountain Goat Closed Area (situate in M.U. 5-15)



Map E4 Taseko Lakes Mountain Goat Closed Area (situate in M.U. 5-4)



Map E5 Eureka-Deception Mountain Goat Closed Area (alfuale in M.U, 5-15)

REGION 5, SPECIAL AREAS, CLOSED AREAS, NO SHOOTING AREAS



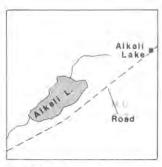
Map E6 Bella Coola Mountain Goat Special Season Area (situate in M.U. 5-8, 5-9) Special Season: Sept. 1 - Sept. 17.

Bag Limit: one (1)

Nature
Conservancy
Area
Bella Coola

Map E7 Rainbow Nature Conservancy Area (situate in M.U. 5-10, 5-11)

The hunting of any wildlife species is prohibited.

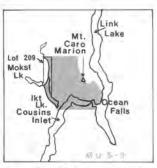


Map E8 Riedemann Sanctuary (situate in M.U. 5-2)

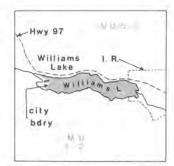
No hunting, trapping or discharge of firearms.



Map E9 Rose Lake No Shooting Area (situate in M.U. 5-2)



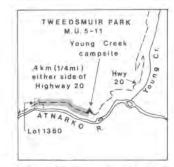
Map E10 Ocean Falls No Shooting Area (situate in M.U. 5-9)



Map E11 Williams Lake No Shooting Area (situate in M.U. 5-2)



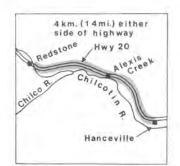
Map E12 Gibralter Mines No Shooting Area (situate in M.U. 5-2)



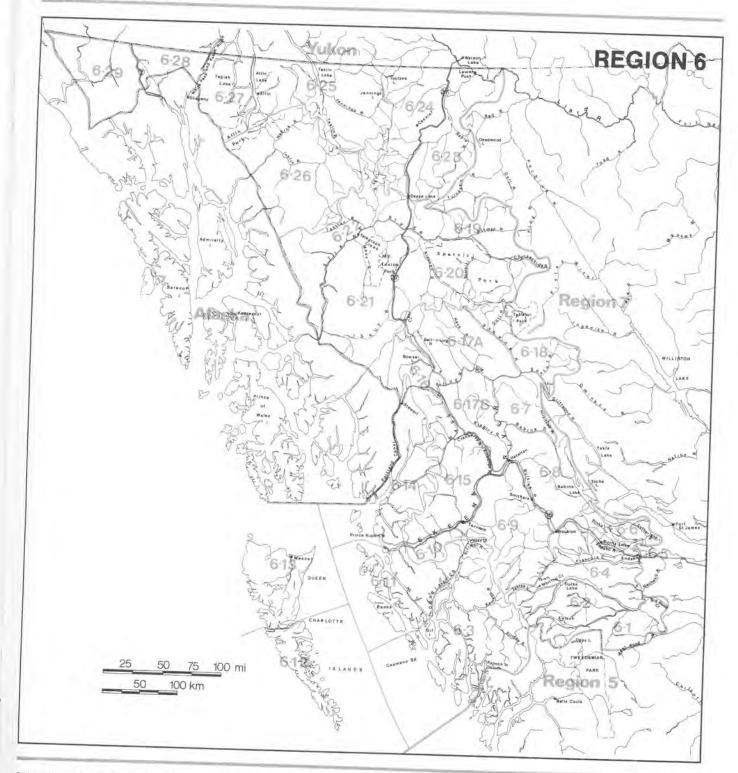
Map E13 Tweedsmuir Park (Hwy. 20) No Shooting Area (situate in M.U. 5-11)



Map E14 Wells No Shooting Area (situate in M.U. 5-15)



Maju E15 Highway 20 Big Same No Hunting Arms (hituate for M.U. 5.13, 5.14)



REGION 6 - SKEENA

Regional Headquarters — Smithers

District Offices — Atlin, Burns Lake, Cassiar, Hazelton, Prince
Rupert, Queen Charlotte City and Terrace

MAJOR REGULATION CHANGES

- (1) Special vehicle regulations have been inclaimed to a special production of the special productions and the special production of the special pro
- (2) Hunters should not Major? In 177 who which resident, huntery the the present to be a control of the Hunters Licence only.
- (3) champry wishing to have minute inc.

 the shared frame Sublember 11: to Date 11: up a subsequent of Humber and Company See Matter to Humber 11: to Date 11: up a subsequent of Humber 12: to Date 11: up a subsequent of Humber 12: to Date 11: up a subsequent of Humber 12: to Date 11: up a subsequent of Humber 12: to Date 11: up a subsequent of Humber 12: to Date 11: up a subsequent of Humber 12: to Date 11: up a subsequent of Humber 12: to Date 11: up a subsequent of Humber 12: up

BAG LIMITS

Deer: The bag limit for Mule (Black-tailed) Deer is one except in M.U.'s 6-12 and 6-13 where the season bag limit is ten (10).

Grouse: The daily aggregate bag limit for grouse (Blue, Spruce (Franklin), Ruffed and Sharp-tailed) is ten (10).

SNOWMOBILE AND SNOW VEHICLE RESTRICTIONS

The use of snowmobiles or snow vehicles to:

- (1) hunt wildlife,
- (2) transport wildlife, or
- (3) transport hunters to or from the location of wildlife is prohibited in M.U.'s 6-4, 6-5, 6-6, 6-8, 6-9, 6-15 and 6-17B, except as authorized by permit by the Fish and Wildlife Branch.

VEHICLE RESTRICTION

The poly recked value of the land of the l

- (1) hand wardlife
- (2) transport wildliff on

COMPULSORY REPORTING

It is mandatory for all Mountain Sheep, Mountain Goat, Grizzly Bear, Cougar and Caribou to be inspected. The designated compulsory check centres in Region 6 are Smithers and Terry Lake (Hwy 37). Compulsory checks may be carried out at all district offices by appointment only. See Page 6 for those portions of an animal which are required.

Special note: Resident hunters wishing to transport a carcass, or portions thereof, through the Yukon Territories (and back to B.C.) must obtain an export and transporting permit. This permit is available from the Smithers Regional office and Terry Lake and may be received prior to the hunt. For full information contact the Fish and Wildlife Branch, Box 3250, Smithers, B.C. VOJ 2NO or phone 847-4415.

NOTICE TO HUNTERS

- (1) Funters mould unto the first of a minimum value is wildlife, transport wildlife as flume or uniter or a force of upon of wildlife in Must o-2 and if it is consistent with the popular at him (% mile) from any may may along start a sound of the use of materials with a first or mile of any ferry landing sites.
- (2) Spatsizi Special restrictions Hunters wishing to hunt within M.U. 6-20 should take note that special regulations apply in that

portion of M.U. 6-20 constituting Spatsizi Provincial Park. Resident hunting of Mountain Sheep, Mountain Goat, Caribou, Grizzly Bear and within Spatsizi Park is by Limited Entry Hunting Licence only. All hunters in Spatsizi Provincial Park must submit a report of their activities, whether successful or not, to a Conservation Officer or the Skeena Regional Office at Smithers. Report forms will be available at Smithers and at District Offices.

(3) B.C. Railway Corridor Vehicle Closed Area — Hunters should take note that, except by permit, the use of all motor vehicles to transport wildlife or hunters to or from the location of wildlife while engaged in a hunting expedition is prohibited in the area parallel to and 2 km perpendicular distance from the mid line of the B.C. Railway right-of-way from the confluence of the Skeena and Mosque Rivers in the south to the intersection of the B.C. Railway right-of-way with Highway 37 in the north. (see Map F6).

(4) Mount Edziza Park — Resident hunting of Mountain Sheep, Mountain Goat and Grizzly Bear is by Limited Entry Hunting Licence only.

(5) Limited Entry Hunting — Hunters should take note of the Limited Entry Hunting section on Page 8.

(6) White (Kermode) and blue (Glacier) colour phases of the Black Bear are closed to hunting throughout Region 6.

(7) Hunters should take note of the NO HUNTING AREA in the vicinity of Sewell near Port Clements on the Queen Charlotte Islands. Contact the Fish and Wildlife Branch for further details.

(8) Hunters should take note of the NO HUNTING and NO SHOOT-ING AREA in the vicinity of Masset, Queen Charlotte Islands. See Map F2.

(9) The hunting of Big Game (see definition) within the Gosnell Creek drainage is prohibited. (see Map F7).

(10) CONVENTION ON INTERNATIONAL TRADE — Export permits will be issued for Bighorn Sheep, Grizzly Bear, Cougar, Lynx, Bobcat and Wolf from the Smithers and Terry Lake Fish and Wildlife Branch office. See Convention of International Trade section on Page 7.

(11) Hunters should note that Lucy Island (in the vicinity of Langara Island, Queen Charlotte Islands) is a Wildlife Sanctuary and that hunting, trapping and the discharge of firearms is prohibited (M.U. 6-13).

(12) No Shooting Areas: Hunters should note the Highway No Shooting Areas as outlined on Page 8.

(13) Bull moose endorsement:

PARKS AND RECREATION AREAS

The following Parks and Recreation Areas are only open to the discharge of firearms during a lawful game hunting season. Parks and Recreation Areas not listed are closed to hunting and closed to the discharge of firearms.

Anthony Islands Park (M.U. 6-12)

Atlin Park (M.U. 6-25, 6-26, 6-27) See Map F3. Atlin Recreation Area (M.U. 6-27) See Map F3.

Boya Lake Park (Shotguns with shot only) (M.U. 6-23) Mount Edziza Park (M.U. 6-21) See Notice to Hunters. Mount Edziza Recreation Area (M.U. 6-21) Spatsizi Park (M.U. 6-20) See Notice to Hunters Tweedsmuir Park (M.U. 6-1, 6-2) See Map F14. Note: Naikoon Park (M.U. 6-13) No person shall hunt or discharge firearms from April 1 to August 31,

MOOSE

- Bulls: Aug. 15 Nov. 8 1 (1) Cow/calf: Oct. 4 - Oct. 12
- Bulls: Aug. 15 Nov. 15 Cow/calf: Oct. 4 - Oct. 12

M.U. 6-20: See Notice to Hunters on Page 44.



OPEN SEASONS

MULE (Black-tailed) DEER

- Bucks: Sept. 15 Oct. 26 1
- * Bucks: June 1 Feb. 28 Antlerless: Oct. 5 - Feb. 28

"Note: The daily possession half for dies." M.U. 36-12 and 6-18 (with the CI). See Maju F7



ELK

Bulls: Sept. 15 - Nov. 15 1



MOOSE

- Bulls: Sept. 15 Oct. 11 1
- Bulls: Oct. 12 Nov. 15 Cow/calf: Oct. 18 - Oct. 26
- Bulls: Sept. 15 Nov. 15

Open only for built magain having no more than 2 times on one antie. San diagram. Page 51. Antilers of but nimese minn. accompany the species license.

See Map F7, F9, F10.

MOUNTAIN SHEEP

Rams only Full curl or greater

Aug. 1 - Oct. 26 1

See Map F23, F28

M.U. 6-20 and 6-21: See Notice to

Hunters, Page 44.



MOOSE

- Bulls: Sept. 15 Nov. 15 1(1) Cow/calf: Oct. 18 - Oct. 26
- Bulls: Aug. 15 Nov. 15 Cow/calf: Oct. 4 - Oct. 19



MOUNTAIN GOAT

- Aug. 15 Oct. 19 1
- Aug. 1 Oct. 15 1

See Maps F11, F12, F25, F26, F27, F29. See Notice to Hunters on Page 44, regarding Spatsizi and Mt. Edziza Parks.



CARIBOU

Bulls: Aug. 15 - Nov. 15 1

Bulls: Aug. 15 - Oct. 19 1

See Map F24

See Notice to Hunters on Page 44, regarding Spatsizi Park.

There is no open season for Caribou in that portion of M.U. 6-21 being Mt. Edziza Park and Mt. Edziza Recreation Area.



GROUSE (Blue, Spruce (Franklin) and Ruffed)

Sept. 15 - Nov. 15 10 (30)

Blue Grouse Only

Sept. 15 - Nov. 15 10 (30)



GRIZZLY BEAR

Sept. 15 - Oct. 26 April 15 - June 15

Sept. 1 - Oct. 26 April 15 - June 15

See Maps F13, F22. See Notice to Hunters on Page 44, regarding Spatsizi and Mt. Ediziza Parks.



SHARP-TAILED GROUSE

Sept. 15 - Nov. 15 10 (10)



BLACK BEAR

Sept. 1 - Nov. 15 April 15 - June 15

Sept. 1 - Nov. 15 April 15 - June 15

See Map F7.



PTARMIGAN

Aug. 15 - Feb. 28 10 (30)



WOLF

* April 1 - March 31 5

April 1 - March 31 10

*Note: In that portion of M.D. 6-1 and 6-2 being Tweedsmuir Park, the open season for wolf is Sept. 1 to March 31



BLACK BRANT

Dec. 21 - Mar. 10 2 (4)

See Provincial Daily Bag Limit for Geese, Page 6.



DUCKS, COOTS, COMMON SNIPE, CANADA GEESE, WHITE-FRONTED GEESE, SNOW GEESE, ROSS' GEESE.

Sept. 1 - Nov. 30

Oct. 16 - Jan. 16

Oct. 2 - Jan. 2

BAG LIMITS:

Ducks: 8 (16) Coots: 10 (20)

Common Snipe: 10 (20)
Canada Geese: 5 (10)
White-Fronted Geese: 5 (10)

Snow Geese: 5 (10) Ross' Geese: 5 (10)

See Provincial Daily Bag Limit for Geese, Page 6.

BAND-TAILED PIGEONS

Sept. 1 - Oct. 26 10 (20)



FUR-BEARERS: OPEN SEASONS FOR FUR-BEARERS (COYOTE, RACCOON, SKUNK, FOX, BOBCAT, LYNX AND WOLVERINE) ARE GIVEN ON PAGE 9.

REGION 6 - SPECIAL AREAS, CLOSED AREAS, NO SHOOTING AREAS



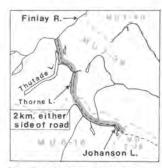
Map F1 Babine Lake Vehicle Closure (attuite in M.U. 6-6) See Notice to Hunters, Page 44



Map F2 Masset No Hunting Area. The hunting of any wildlife species is prohibited.



Map F3 Atlin Park No Hunting Area (situate in M.U. 6-25, 6-27)



Map F4 Omineca Road Corridor No Hunting Area (situate in M.U. 6-18, 7-39)



Map F5 Alice Arm No Hunting Area (situate in M.U. 6-14)



Map F6 British Columbia Railway Corridor No Hunting Area (situate in M.U. 6-17B, 6-18, 6-19, 6-20) British Columbia Railway Cor-

British Columbia Railway Corridor Vehicle Closed Area. See Notice to Hunters, Page 44.

REGION 6, SPECIAL AREAS, CLOSED AREAS, NO SHOOTING AREAS



Map F7 Gosnell Creek Special Area (situate in M.U. 6-9) The hunting of Big Game animals (see Definition) is prohibited.



Map F8 Delkatia Slough Wildlife Sanctuary (situate in M.U. 6-13)

No hunting, trapping or discharge of firearms.

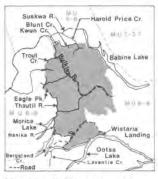


Map P9 Morice River Moose Closed Area (situate in M.U. 5-9)

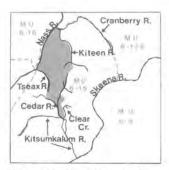
There shall be no upen saason on moose from Sept. 15 to Oct. 15. The open season for built moose only shall be from Oct. 16 to Nov. 15.



Map P10 Natine Valley Moose Closed Area (alliante in M.D. 6-4, 5-9)



Map F11 Bulkley River Mountain Goat Closed Area (situate in M.U. 6-4, 6-8, 6-9)



Map F12 Nass-Kiteen River Mountain Goat Closed Area (situate in M.U. 6-15)



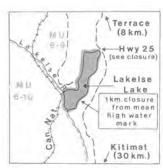
Map F13 Maroon Creek Grizzly Bear Closed Area (situate in M.U. 6-15)



Map F14 Tweedsmuir Park and Eutsuk Nature Conservancy No Hunting Area (situate in M.U. 6-1, 6-2, 6-4)



Map F15 Spatsizi (Coldfish-Gladys Lake) Ecological Reserve (situate in M.U. 6-20) No Hunting Area.



Map F16 Lakelse Lake Shotguns Only Area (situate in M.U. 6-9)

The discharge of rifles or shotguns with rifled slugs is prohibited.



Map F17 Braun's Island No Shooting Area (cituate in M.U. 6-10)



Map F18 Wistaria No Shooting Area (situate in M.U. 5-4)

REGION 6, SPECIAL AREAS, CLOSED AREAS, NO SHOOTING AREAS



Map F19 Kathlyn Lake No Shooting Area (situate in M.U. 6-9)



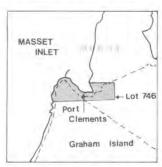
Map F23 Tereherentin Mountáin Sheeg Limited Entry Hunting Aren (alluste to M.U. 1-28, 5-29)

Mountain Shoop having in 1995, ares a by similard Britis Huming licence or by mon-roundom quota regularizone.



Map F27 Tagish Highlands Mountain Goat Limited Entry Hunting Area (situate in M.U. 6-27, 6-28)

Mountain Goat hunting in this area is by Limited Entry Hunting licence or by non-resident quota regulations.



Map F20 Port Clements No Shooting Area (situate in M.U. 6-13)



Map F24 Timin Mateau Caribou Limited Entry Hunting Area (situate in M.U., 0-25) Canbou funting in the area is 2y Limited Entry Hunting compared by your resident quota requisitions.



Map F28 Taglsh Highlands Mountain Sheep Limited Entry Hunting Area (situate in M.U. 6-27)

Mountain Sheep hunting in this area is by Limited Entry Hunting licence or by non-resident quota regulations.



Map F21 Todagin Mountain No Shooting Area (situate in M.U. 6-20)

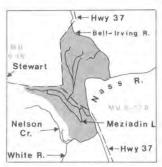


Map F25 Tahlsa Range Mountain Goal Limited Entry Hunting Area (altuate in M.U. 5-2). Vountain Goar framing up this area in by Laminu Entry Hunting Journal of by non-resident mountains programment.



Map F29 Bulkley Ranges Mountain Goat Limited Entry Hunting Area (situate in M.U. 6-4)

Mountain Goat hunting in this area is by Limited Entry Hunting licence or by non-resident quota regulations.

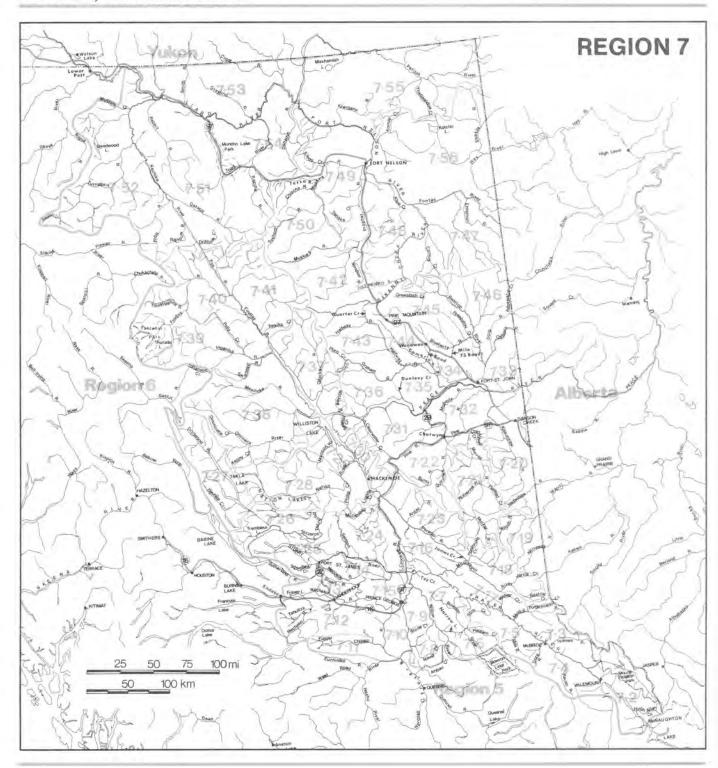


Map F22 Meziadin Grizzly Bear Limited Entry Hunting Area (altuate in M.U. 6-16) Grizzly Bear hunting in this area is by Limited Entry Hunting licence or by non-resident queta regulations



Map F26 Nass Mountain Goat Limited Entry Hunting Area (situate in M.U. 6-15)

Mountain Goat hunting in this area is by Limited Entry Hunting licence or by non-resident quota regulations.



REGION 7. OMINECA-PEACE — OPEN SEASONS

REGION 7 - OMINECA - PEACE

Regional Headquarters - Plaza 400, 1011 - 4th Avenue, Prince George

Sub-Regional Office - Fort St. John

District Offices - Dawson Creek, Fort Nelson, Mackenzie, Valemount and Vanderhoof

MAJOR REGULATION CHANGES

(1) No Hunting Areas have been established in the vicinity of Grove Burn (East of Prince George), Drybrough Peak (M.U. 7-39) and McBride (M.U. 7-3).

(2) Hunters should note that special antler restrictions apply to bull moose in several M.U.'s during the early portion of the open sea-

(3) Hunters wishing to hunt mature bull moose in M.U.'s 7-7 to 7-9. 7-11 to 7-16, 7-24, 7-25, 7-27 and 7-28 must obtain an "endorsement". See Notice to Hunters.

BAG LIMITS

Deer: The seasonal aggregate bag limit for Mule (Black-tailed) Deer and White-tailed Deer is two (2); only one of each species.

Grouse: The daily bag limit for grouse (Blue, Spruce (Franklin), Ruffed, Sharp-tailed and Ptarmigan) is ten (10) of each species in Region 7.

NOTICE TO HUNTERS

(1) The southeastern boundary between M.U.'s 7-33 and 7-46 is the Osborne River.

(2) No Shooting Areas: Hunters should note the Highway No Shooting Areas as outlined on Page 8.

(3) Bull moose endorsement: the hundring of makes and more or shoots such as you Applications for end, seems are matrix in Transportation and Exeand Each and Wards Owned office promise committee annual committee Amount & 1980 of the country for a country of the 1970 of Sant Average divines agreem the district of the book of the control of

(4) Hunters should take note of the following areas where the operation of all vehicles to transport wildlife or hunters to or from the location of wildlife is prohibited. (Vehicular access boundary signs will be posted).


a) that portion of M.U. 7-17 being the drainage of P.O.B. Creek (see Map G15).

b) that portion of M.U. 7-17 being the drainage of Walker

c) that portion of M.U. 7-3 being the drainages between East Twin and Fleet Creeks, (See Map G11).

COMPULSORY REPORTING

It is mandatory for all Mountain Sheep, Mountain Goat, Grizzly Bear, Cougar and Caribou to be inspected. Designated compulsory check centres are Prince George, Fort St. John, Fort Nelson and Terry Lake (Highway 37). Animals may be checked at all other district offices by appointment only. See Page 7 for those portions of an animal which are required.



SNOWMOBILE RESTRICTIONS

The use of snowmobiles to:

(1) hunt wildlife.

(2) transport wildlife, or

(3) transport hunters to or from the location of wildlife is prohibited in M.U.'s 7-1 to 7-18, 7-23 to 7-30, and 7-37.

The use of snowmobiles, motorcycles or other unconventional offhighway motor vehicle to:

(1) hunt wildlife.

(2) transport wildlife, or

(3) transport hunters to or from the location of wildlife is prohibited in M.U.'s 7-38 and 7-39.

NOTE: A licenced trapper is exempt from (2) above within the area for which he is authorized by licence to trap, and only respecting fur-bearing animals during the legal trapping season.

CONVENTION ON INTERNATIONAL TRADE - Export permits will be issued for Bighorn Sheep, Grizzly Bear, Cougar, Lynx, Bobcat and Wolf from the Prince George and Fort St. John Fish and Wildlife offices, and an appointment is necessary at Fort Nelson. See Notice to Non-Resident Hunters section on Page 5.

PARKS AND RECREATION AREAS

The following Parks and Recreation Areas are only open to the discharge of firearms during a lawful game hunting season. Parks and Recreation Areas not listed are closed to hunting and closed to the discharge of firearms.

Cord Lake Park (M.U. Cort I fire Mile G29)

Gwillim Lake Recreation Area (M.U. 7-21) Kwadacha Wilderness Park (M.U. 7-41, 7-42, 7-50) Mount Robson Park (M.U. 7-1)

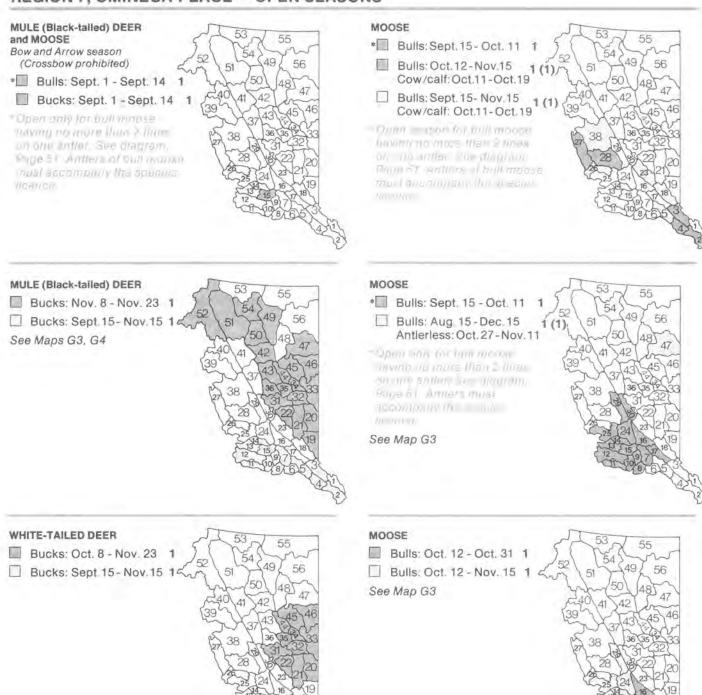
Muncho Lake Park (M.U. 7-51, 7-54) See Map G23.

Stone Mountain Park (M.U. 7-50, 7-51, 7-54)

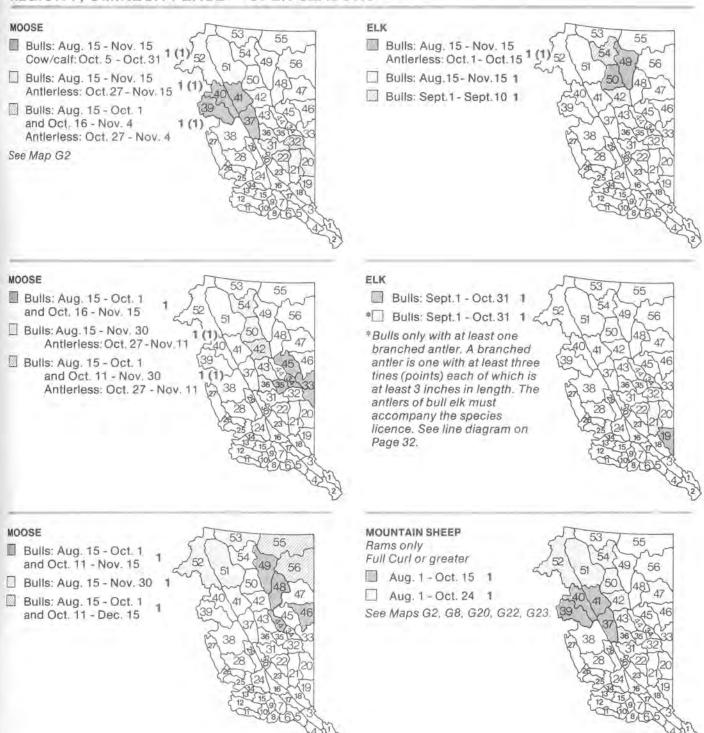
Stuart Lake Park (M.U. 7-25)

Tatlatul Park (M.U. 7-39)

REGION 7, OMINECA-PEACE - OPEN SEASONS



REGION 7, OMINECA-PEACE - OPEN SEASONS

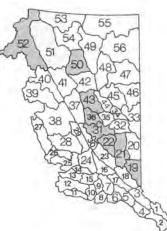


REGION 7, OMINECA-PEACE - OPEN SEASONS MOUNTAIN GOAT Aug. 15 - Oct. 15 1 Sept. 1 - Sept. 30 1 Mountain Goats are sensitive to harvest. Hunters are encouraged to select male Mountain Goat when hunting. See Maps G2, G4, G8, G9, G11, G13, G14, G18, G19, G21, G23, G31. CARIBOU Bulls: Aug. 23 - Sept. 15 1 Bulls: Aug. 15 - Sept. 15 1 See Maps G12, G16, G18, G19

GRIZZLY BEAR

- Sept. 1 Oct. 26: 1980 April 15 - June 15: 1981
- Sept. 15 Nov. 15: 1980 April 15 - June 15: 1981

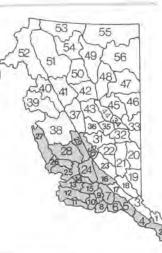




GRIZZLY BEAR

- Sept. 15 Nov. 15: 1980 April 15 - May 31: 1981
- Sept. 1 Nov. 15: 1980 April 15 - June 15: 1981

See Map G10



CARIBOU

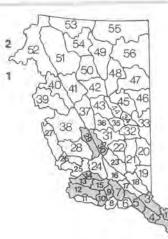
- Bulls: Aug. 15 Oct. 15 1
- Bulls: Aug. 23 Oct. 15 1 2

See Maps G2, G8, G9.



BLACK BEAR

- Sept. 1 Nov. 15: 1980 April 15 - June 15: 1981
- Sept. 1 Nov. 15: 1980 April 15 - June 15: 1981



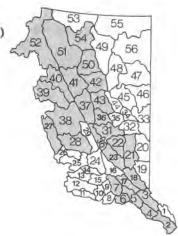
REGION 7. OMINECA-PEACE - OPEN SEASONS

BLACK BEAR

- Sept. 1 Oct. 26: 1980 April 15 - June 15: 1981
- Sept. 1 Oct. 26: 1980 April 15 - June 15: 1981

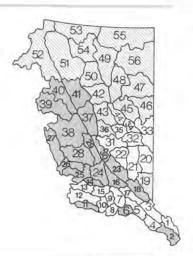


- **BLUE GROUSE**
- Sept. 1 Nov. 15 10 (30)

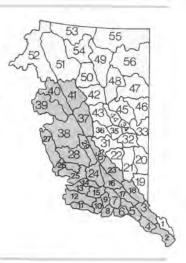


WOLF

- Aug. 1 May 31 3
- April 1 March 31 10
- Aug. 1 April 30 3



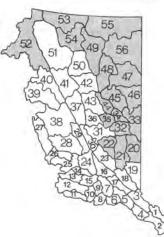
- SPRUCE (Franklin) and RUFFED GROUSE
- Sept. 8 Nov. 15 10 of each (30 of each)
- Sept. 1 Nov. 15 10 of each (30 of each)



FUR-BEARERS: OPEN SEASONS FOR FUR-BEARERS (COYOTE, RACCOON, SKUNK, FOX, BOBCAT, LYNX AND WOLVERINE) ARE GIVEN ON PAGE 9.

SHARP-TAILED GROUSE

Sept. 1 - Nov. 15 10 (30)



REGION 7, OMINECA-PEACE — OPEN SEASONS

PTARMIGAN

Aug. 15 - Feb. 28 10 (30)



DUCKS, COOTS, SNOW GEESE, ROSS' GEESE, CANADA GEESE WHITE-TAILED GEESE, COMMON SNIPE

Sept. 1 - Nov. 30

Bag Limits: Ducks: 8 (16) Coots: 10 (20)

Snow Geese: 5 (10) Ross' Geese: 5 (10)

White-tailed Geese: 5 (10)
Canada Geese: 5 (10)
Common Snipe: 10 (20)

See Map G24

See Provincial Daily Bag Limit for

Geese, Page 6.



REGION 7, SPECIAL AREAS, CLOSED AREAS, NO SHOOTING AREAS



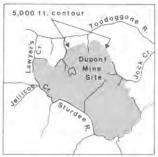
Map G1 Stewart Lake Special Weapons Area (situate in M.U. 7-32)

Muzzle loaders, long bows and cross bows only are permitted for the hunting of Moose during the special season.

Special Season: Dec. 1 - Dec.

Bag Limit: Moose (either sex) 1
(1)

Permits: Permits will be issued "on demand" during regular working hours from the Fort St. John Fish and Wildlife Branch office, commencing Nov. 1, 1980.



May G2 Edwards by We Hunting Area (situate in M D.7 28). Hunting of any wildlife period



Miss C3 Tales Magnish Money Viewing 2002 (attento in M.U. 7-8) Sunting of any wildles



Many Cal Hollens Blogs Not Hunting room enfonts in M.D. [49]

Huming of any wallifu success

REGION 7, SPECIAL AREAS, CLOSED AREAS, NO SHOOTING AREAS



Map G5 Groundbirch Restricted Hunting Area (situate in M.U. 7-21) Hunting is prohibited from June 1 to October 31.



Map G6 Goodlow Restricted Hunting Area (situate in M.U. 7-33) Hunting is prohibited from

June 1 to October 31.

Sunset Community Pasture River

MU 7-32

Sunset Valley Prairie Valley

Map G7 Sunset Prairie Restricted Hunting Area (situate in M.U. 7-32) Hunting is prohibited from June 1 to October 31.



Map G8 Omineca Road Corridor No Hunting Area (situate in M.U. 6-18, 7-39)



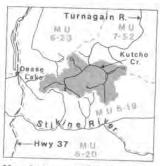
Map G9 Mt. Ogden Mountain Goat and Caribou Closed Area (situate in M.U. 7-38)



Map G10 Canoe Reach Grizzly Bear Closed Area (situate in M.U. 7-2)



Map G11 East Twin Creek Mountain Goat Closed Area (situate in M.U. 7-3) Also See Vehicle Restrictions, Page 51.



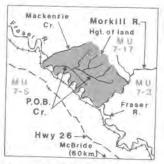
Map G12 Turnagain River Caribou Closed Area (situate in M.U. 7-52)



Map G13 Kiwa Creek Mountain Goat Closed Area (situate in M.U. 7-4)



Map G14 Dunster-Castle River Mountain Goat Closed Area (situate in M.U. 7-4)

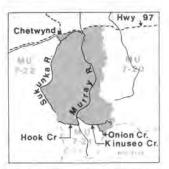


Map G15 P.O.B. Creek Vehicle Closure (situate in M.U. 7-17) See Vehicle Restrictions, Page 51.

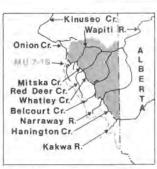


Map G16 Racing River Caribou Closed Area (situate in M.U. 7-51)

REGION 7, SPECIAL AREAS, CLOSED AREAS, NO SHOOTING AREAS



G18 Murray-Kinuseo Creek Caribou and Mountain Goat Closed Area (situate in M.U. 7-21)



Map G19 Wapiti River Mountain Goat and Caribou Closed Area (situate in M.U. 7-19)



Map G20 Peace River Reach Stone Sheep Closed Area (situate in M.U. 7-36)



Map G21 Sikanni River Mountain Goat Closed Area (situate in M.U. 7-42, 7-43)



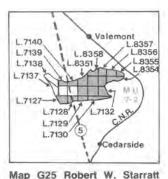
Map G22 Dunedin River Mountain Sheep Closed Area (situate in M.U. 7-54)



Map G23 Muncho Park Mountain Sheep and Mountain Goat Closed Area (situate in M.U. 7-51, 7-54)

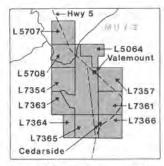


Map G24 Peace River Duck, Coot, Snow Goose, Canada Goose, White-fronted Goose and Common Snipe Closed Area (situate in M.U. 7-33)

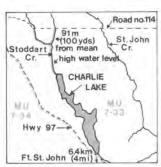


Wildlife Sanctuary (situate in M.U. 7-2) No hunting, trapping or dis-

charge of firearms.



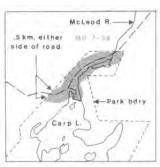
G26 Valemount No Shooting Area (situate in M.U. 7-2)



Map G27 Charlie Lake No Shooting Area (situate in M.U. 7 - 33)

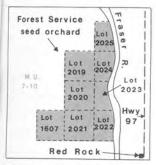


Map G28 Parren's Beach No Shooting Area (situate in M.U. 7-13, 7-25)



Map G29 Carp Lake Park (situate in M.U. 7-24) Hunling and the dischurge of firearms is prohibiled.

REGION 7, SPECIAL AREAS, CLOSED AREAS, NO SHOOTING AREAS



Map G30 Red Rock Seed Orchard No Shooting Area (situate in M.U, 7-10)



Map G31 Holmes River Mountain Goat Limited Entry Hunting Area (situate In M.U. 7-3)
Mountain Goat hunting in this area is by Limited Entry Hunting Licence only or by non-resident quota regulations.



FISH AND WILDLIFE BRANCH REGIONAL AND DISTRICT OFFICES

REGION 1 VANCOUVER ISLAND

Regional Headquarters NANAIMO 324 Terminal Avenue Phone 754-1371 Postal Code V9R 5C8

District Offices CAMPBELL RIVER 670 Island Highway Phone 287-2241 Postal Code V9W 2C3

COURTENAY Room 211, Courthouse, 420 Cumberland Road Phone 344-3281 Postal Code V9N 5M6

DUNCAN 262 Station Road Phone 746-6183 loc. 251 Postal Code V9L 1N1

GOLD RIVER Box 378 Phone 283-2513 Postal Code V0P 1G0

PORT ALBERNI Court House 4515 Elizabeth Street Phone 724-3268 Postal Code V9Y 6L5

PORT HARDY Box 1290 Phone 949-6272 Postal Code V0N 2P0

VICTORIA 1019 Wharf Street Phone 387-3091 Postal Code V8W 2H1

REGION 2 LOWER MAINLAND

Regional Headquarters BURNABY 4240 Manor Street Phone 435-4137 Postal Code V5G 1B2

District Offices CHILLIWACK 13 B Mill Street Phone 792-7274 Postal Code V2P 4N3

HOPE Box 1270 Phone 869-9220 Postal Code V0X 1L0 MAPLE RIDGE 22725 Selkirk Avenue Phone 463-9270 Postal Code V2X 2Y1

PEMBERTON Box 279 Phone 894-6622 Postal Code VON 2L0

POWELL RIVER # 125 - 6953 Alberni St. Phone 485-2554 Postal Code V8A 2B8

SECHELT Box 535 Phone 885-2004 Postal Code V0N 3A0

SQUAMISH Box 187 Phone 892-5971 Postal Code V0N 3G0

SURREY 2-17744-57th Ave. Phone 576-9486 Postal Code V3S 1H2

REGION 3 THOMPSON-NICOLA

Regional Headquarters KAMLOOPS # 103-1959 E. Tr.-Canada Highway Phone 374-5102 Postal Code V2C 4A2

District Offices CLEARWATER Box 490 Phone 674-3722 Postal Code V0E 1N0

CLINTON Box 220 Phone 459-2341 Postal Code V0K 1K0

LILLOOET Box 220 Phone 256-4636 Postal Code V0K 1V0

MERRITT Box 1126 Phone 378-2814 Postal Code V0K 2B0

SALMON ARM Box 123 Phone 823-3726 Postal Code V0E 2T0

REGION B OKANAGAN

Regional Headquarters PENTICTON 257 Brunswick St. Phone 493-2714 Postal Code V2A 5P9

District Offices KELOWNA 1923 Kent Road Phone 860-6291 Postal Code V1Y 7S6

PRINCETON Box 1000 Phone 295-6343 Postal Code V0X 1W0

VERNON 5-4320 29th Street Phone 542-8436 Postal Code V1T 5B8

REGION 4 KOOTENAY

Regional Headquarters NELSON 310 Ward Street Phone 352-2211 Postal Code V1L 554

District Offices CRANBROOK Room 216, Court House Phone 489-2311 Postal Code V1C 2P3

CRESTON Box 1550 Phone 428-7611 Postal Code V0B 1G0

FERNIE Box 640, Courthouse Phone 423-7551 Postal Code V0B 1M0

GOLDEN Box 1313 Phone 344-6114 Postal Code V0A 1H0

GRAND FORKS Box 388 Phone 422-8714 Postal Code V0H 1H0

INVERMERE Box 233 Phone 342-9910 Postal Code VOA 1K0 KIMBERLEY 1565 Victoria Avenue Phone 427-2461 Postal Code V1A 3A2

NAKUSP Box 183 Phone 265-3522 Postal Code V0G 1R0

NELSON 544 Stanley St. Phone 352-2211 Postal Code V1L 1N2

TRAIL 1525 Bay Avenue Phone 364-2025 Postal Code V1R 4B2

REGION 5

Regional Headquarters WILLIAMS LAKE 540 Borland Street Phone 392-5261 loc. 371-2 Postal Code V2G 1R8

District Offices: ALEXIS CREEK Phone 394-4343 Postal Code VOL 1A0

BELLA COOLA Box 32 Phone 799-5514 Postal Code V0T 1C0

100 MILE HOUSE Box 187, Kilgren Block Phone 395-4021 Postal Code V0K 2E0

QUESNEL 350 Barlow Street Phone 992-5591 Postal Code V2J 2T4

WILLIAMS LAKE 150 - 1st Avenue North Phone 392-2564 Postal Code V2G 1Y7

REGION 6

Regional Headquarters: SMITHERS Box 3250, Courthouse Phone 847-4411 Postal Code VOJ 2N0 District Offices: ATLIN Box 180 Phone 651-7501 Postal Code VOW 1A0

BURNS LAKE Box 285, 108 2nd Avenue Phone 692-3566 Postal Code VOJ 1E0

CASSIAR Box 55 Phone 778-7342 Postal Code V0C 1E0

NEW HAZELTON Box 309 Phone 842-5319 Postal Gode V0J 2J0

PRINCE RUPERT Court House 100 Market Place Phone 624-2121 Postal Code V8J 187

QUEEN CHARLOTTE CITY Box 370 Phone 559-4282 Postal Code VOT 150

TERRACE 4826 Pohle Avenue Phone 635-5423 Postal Code V8G 4P8

REGION 7 OMINECA-PEACE

Regional Headquarters PRINCE GEORGE Plaza 400 1011 Fourth Ave. Phone 562-8131 foc. 360 Postal Code V2L 3G7

District Offices: DAWSON CREEK 1201 - 103rd Avenue Phone 782-5931 loc. 374 Postal Code V1G 4J2

FORT NELSON Box 247 Phone 774-6947 Postal Code VOC 1R0

FORT ST. JOHN 9711 100th Avenue Phone 785-8011 Postal Code V1J 1Y2 MACKENZIE Box 269 Phone 997-3310 Postal Code VOJ 2C0

PRINCE GEORGE 1600 3rd Avenue Phone 562-8131 loc. 230 Postal Code V2L 3G6

VALEMOUNT Box 39 Phone 566-4398 Postal Code V0E 2Z0

VANDERHOOF Box 980 Phone 567-4467 Postal Code V0J 3A0